

BOROUGH COUNCIL AGENDA TUESDAY, APRIL 9, 2024 – 7:00 P.M.

Richard Mathews, Council President, Presiding Pledge of Allegiance Roll Call

REGULAR MEETING

- 1. Approval of Minutes: March 12, 2024, Regular Meeting
- 2. Open to the public
 - a. Citizens wishing to comment will be recognized in the Order of their listing on the Appearance Sheet and are asked to stand up and give their name, address, and organization they represent (if applicable). Impromptu comments are limited to five minutes per individual.
- 3. Ordinances and Resolutions

4. Mayor's Report – R. Harris

- a. Police Report
- b. Around Town
- c. Upcoming Events & Meetings of Interest
- d. In Requiem

5. Fire/EMS/EMA Report

6. Committee Reports

- **a.** Committee Applicants
- **b.** Planning Commission
- c. Community Park Ad Hoc Committee
- **d.** Nature Trail Ad Hoc Committee
- e. 50th Anniversary Ad Hoc Committee

7. Administrative Business – Borough Manager

- a. Treasurer's Report March 2024
- **b.** 2024 Materials Bid Contract Awards
- c. 2024 Fuel Bid 2nd Request For Advertisement
- **d.** Fishing Derby Appropriation Request

8. Unfinished Business

a. Grant Funding Updates

9. New Business

- a. Proposed Zoning Amendment Transitional Density Residential Overlay District
- **b.** Eluma, Inc., Agreement to Continue its Substantive Validity Challenge Before the ZHB

10. Open to the public

a. Citizens wishing to comment will be asked to stand up and give their name, address, and organization they represent (if applicable). Impromptu comments are limited to five minutes per individual.

11. Adjournment

MAYOR'S REPORT



March 2024 Police Report

by Chief Clifford J. Weikert Carroll Valley Borough Police



Special Events:

April 27th from 10AM to 2PM, Carroll Valley Police Department, with Liberty Twp and Cumberland Twp PDs, in cooperation with the US Drug Enforcement Agency and Collaborating for Youth, will give the public its 26th opportunity in 10 years to prevent pill abuse and theft by removing from their homes potentially dangerous expired,



unused, and unwanted prescription drugs. Start collecting them now and bring your pills for disposal. Find other locations at <u>http://www.deadiversion.usdoj.gov/drug_disposal/takeback/</u>



 As a reminder, the Carroll Valley Borough Police Department has partnered with the Rite Aid Foundation and KidCents Safe Medication Disposal Program to offer a medication disposal unit at the police station. Items accepted include prescription medications and over-the-counter medications. This collection will not accept illegal drugs or paraphernalia, lotions or liquids, inhalers, aerosol cans, needles, thermometers and hydrogen peroxide. Drop off can be made anytime the office is open. The department does not collect any information from the individual dropping off the medications.

Around Town:



Meet Nicholas McIntrye, our new officer. McIntrye was sworn in by Mayor Ron Harris and McIntyre has been on the streets for one week protecting the public. If you see him on the street, say hi.

Crime Data:

Key to reading the following page:

- At the top left, you see overall statistics for the month. Total offenses and clearance rate refer to Group "A" offenses. Arrests refer to Group "A" and Group "B". This data is only for Carroll Valley Borough.
- 2. It also includes crime rates and arrest rates, however this calculation is not yet functioning on the PA State Police system, so they display as -0-. When working correctly, they will report in the national standard of per 100,000 population. As such, when it does calculate, it shows the rate as if the Carroll Valley population was 100,000. By doing this, it makes the rate comparable regardless of the size of the jurisdiction.
- The column below on the left shows all Group "A" offenses. Offenses can be generally cleared by:
 - a. Arrest (by charging someone with the crime).
 - b. Victim Refused Prosecution = Prosecution limited by victim, or;
 - c. Exceptional Clearance = Charges could be filed but for cause are not.
- 4. In the center, NIBRS adds additional categories, and you can see how they compare year over year for the month reported.
- 5. On the right column, you first see a list of arrests for Group "A" offenses, divided into adults and juveniles.
- 6. At the bottom of the right column, Group "B" arrests are listed. As a major change in NIBRS reporting, Group "B" offenses are only listed when an arrest occurs. Unsolved Group "B" offenses are no longer reported.
- 7. Each NIBRS offense belongs to one of three categories: Crimes Against Persons, Crimes Against Property, and Crimes Against Society. Crimes Against Persons, e.g., murder, rape, and assault, are those whose victims are always individuals. The object of Crimes Against Property, e.g., robbery, bribery, and burglary, is to obtain money, property, or some other benefit. Crimes Against Society, e.g., gambling, prostitution, and drug violations, represent society's prohibition against engaging in certain types of activity; they are typically victimless crimes in which property is not the object.



Offense and Arrest Summary Report

Printed On: 04/04/2024

Beginning Date: 03/01/2024

Ending Date: 03/31/2024

Page 1 of 1

Agency: CARROLL VA										
Municipality: Carroll		-					Dementio			
Total Offenses	1	Clearanc		100%		Arrest	t Reportii	ng	_	
% change from last year	-50%	Last years		50%	Group "A"	Adult	Juvenile	Unknown	Total Arrests	Arrests Reporte Last Yea
Total Arrests	2		ne Offenses		Murder	0	0	0	0	
% change from last year	0	Law Offic	ers Assaulted		Negligent Manslaughter	0	0	0	0	
Group A Crime Rate per	22.30		/ based reporting	g 0.00	Justifiable Homicide	0	0	0	0	
100,000 Population :		Crime Ra Populatio	te per 100,000		Rape	0	0	0	0	
Arrest Rate per 100,000	44.59	ropulatio			Robbery	0	0	0	0	
Population :	11.00				Aggravated Assault	0	0	0	0	
					Burglary	0	0	0	0	
Offens	e Reporting				Larceny	0	0	0	0	
	Offenses	Offenses	Offenses		Motor Vehicle Theft	0	0	0	0	
Group "A"	Reported	Cleared	Reported Last Year	Crime Against Person	Arson	0	0	0	0	
Murder	0	0	0	0 - This year	Simple Assault	0	0	0	0	
Negligent Manslaughter	0	0	o	0 - Last year	Intimidation	0	0	0	0	
Justifiable Homicide	0	0	o	0 - Percent Change	Bribery	0	0	0	0	
Rape	0	0	o	2-	Counterfeiting/Forgery	0	0	0	0	
Robbery	0	0	0		Vandalism	0	0	0	0	
Aggravated Assault	0	0	0		Drug/Narcotic Violations	1	0	0	1	
Burglary	0	0	1		Drug Equipment Violations	0	0	0	0	
Larceny	0	0	o	Crime Against Property	Embezzlement	0	0	0	0	
Motor Vehicle Theft	0	0	o	0 - This year	Extortion/Blackmail	0	0	0	0	
Arson	0	0	0	2 - Last year	Fraud	0	0	0	0	
Simple Assault	0	0	0	-100% - Percent Change	Gambling	0	0	0	0	
Intimidation	0	0	o	-100% -1 ercent onange	Kidnapping	0	0	0	0	
Bribery	0	0	o		Pornography	0	0	0	0	
Counterfeiting/Forgery	0	0	1		Prostitution	0	0	0	0	
Vandalism	0	0	0		Sodomy	0	0	0	0	
Drug/Narcotic Violations	1	1	0		Sexual Assault w/Object	0	0	0	0	
Drug Equipment Violations	0	0	o	Crime Against Society	Fondling	0	0	0	0	
Embezzlement	0	0	o	1 - This year	Incest	0	0	0	0	
Extortion/Blackmail	0	0	o	0 - Last year	Statutory Rape	0	0	0	0	
Fraud	0	0	0	0 - Percent Change	Stolen Property	0	0	0	0	
Gambling	0	0	0		Weapons Law Violations	0	0	0	0	
Kidnapping	0	0	0		Human Trafficking, Commercial Sex Acts	0	0	0	0	
Pornography	0	0	0		Human Trafficking,	0	0	0	0	. (
Prostitution	0	0	0		Involuntary Servitude					
Sodomy	0	0	0		Animal Cruelty	0	0	0	0	(
Sexual Assault w/Object	0	0	0		Total Group A Arrests	1	0	0	1	(
Fondling	0	0	0		Group "B" Arrests			- I		
Incest	0	0	0		Bad Checks	0	0	0	0	(
Statutory Rape	0	0	0		Curfew/Vagrancy	0	0	0	0	, i
Stolen Property	0	0	0		Disorderly Conduct	0	0	0	0	Ì
Weapons Law Violations	0	0	0		DUI	1	0	0	1	
Human Trafficking, Commercial	0	0	0		Drunkenness	0	0	0	0	
Sex Acts		-			Family Offenses-nonviolent	0	0	0	0	
Human Trafficking, Involuntary Servitude	0	0	0		Liquor Law Violations	0	0	0	0	
Servitude Animal Cruelty	0	0	0		Peeping Tom	0	0	0	0	
- and orderly	, v	J			Runaways	0	0	0	0	
Total Group "A"	1	1	2		Trespass	0	0	0	0	č
						U	U	v .	• •	

Total Group B Arrests

Total Arrests

Note: Last years figures are provided for comparison purposes only.

Calls for Service:

Carroll Valley Calls for Service Month	Total
ANIMAL COMPLAINT	1
ASSIST - FIRE/EMS	13
ASSIST - OTHER POLICE	4
DOMESTIC DISTURBANCE	7
MENTAL HEALTH / WELFARE	6
MISC CALL FOR SERVICE	12
TRAFFIC COMPLAINT	6
VEHICLE STOP	30
Z FOLLOW-UP	22
SUSPICIOUS ACTIVITY	5
DISTURBANCE/NOISE	2
ALARM	1
PTFTNA - PTHEFT NOT ACTV	1
TRESPASS	1
THEFT	2
THREATS / HARRASSMENT / STALKING	1
ASSAULT	1
DRIVING UNDER THE INFLUENCE	1
DRUG ACTIVITY	1
Grand Total	117

Carroll Valley Calls for Service YTD	Total
ALARM	6
ANIMAL COMPLAINT	13
ASSAULT	3
ASSIST - FIRE/EMS	39
ASSIST - OTHER POLICE	14
CHILD WELFARE	1
CRIMINAL MISCHIEF	4
DISTURBANCE/NOISE	7
DOMESTIC DISTURBANCE	19
DRIVING UNDER THE INFLUENCE	1
DRUG ACTIVITY	1
FRAUD	5
MENTAL HEALTH / WELFARE	17
MISC CALL FOR SERVICE	36
SUSPICIOUS ACTIVITY	10
THEFT	16
THREATS / HARRASSMENT / STALKING	5
TRAFFIC COMPLAINT	40
TRESPASS	3
VEHICLE CRASH	15
VEHICLE STOP	73
Z COURT / JUSTICE	1
Z FOLLOW-UP	42
Grand Total	371

Traffic Enforcement:

 Officers conducted vehicle stops and handled crashes this month as listed above. Together these resulted in the following citations, faulty equipment notices, and warnings.



Citation,Faulty Equipment, Warning	Count:
1301 (Title 75) - Registration and certificate of title required	4
1371 (Title 75) - Operation following suspension of registration	1
3309 (Title 75) - Driving on roadways laned for traffic	1
3362 (Title 75) - Maximum speed limits	10
4303 (Title 75) - General lighting requirements	3
5503 (Title 18) - Disorderly conduct	3
Grand Total	22

Miscellaneous:

Calls f	or Service	March 2023	March 2024	YTD 2023	YTD 2024
	Calls from Public	82	87	271	293
	Officer initiated	32	30	68	78
	Total CV Calls	114	117	339	371

	Vehic	Vehicle Mileage						
		Starting	Ending	Total				
20	2017 Dodge Charger Unmarked	28,590	29,751	1,161				
22	2017 Dodge Charger Marked	89,713	89,727	14				
49	2023 Dodge Durango Marked	6,379	7,870	1,491				
50	2023 Dodge Durango Marked	4,620	6,309	1,689				
			Total	4,355				



March 2024 Fairfield

Police Report Supplement



_{by} Chief Clifford Weikert Carroll Valley Borough Police

Calls for Service:

This data represents all calls for service we receive from the Adams County Department of Emergency Services which accounts for most of our calls. It also includes officer-initiated calls, like traffic stops and follow ups as well as complaints received on station or by other means.

Fairfield Calls for Service Month	Total
ANIMAL COMPLAINT	1
ASSIST - FIRE/EMS	3
ASSIST - OTHER POLICE	1
DOMESTIC DISTURBANCE	1
MENTAL HEALTH / WELFARE	5
SUSPICIOUS ACTIVITY	1
THEFT	1
THREATS / HARRASSMENT / STALKING	2
TRAFFIC COMPLAINT	3
VEHICLE CRASH	1
VEHICLE STOP	34
Z FOLLOW-UP	2
Grand Total	55

Fairfield Calls for Service YTD	Total
ANIMAL COMPLAINT	1
ASSAULT	1
ASSIST - FIRE/EMS	9
ASSIST - OTHER POLICE	3
CHILD WELFARE	1
CRIMINAL MISCHIEF	1
DISTURBANCE/NOISE	2
DOMESTIC DISTURBANCE	2
DRIVING UNDER THE INFLUENCE	1
MENTAL HEALTH / WELFARE	8
MISC CALL FOR SERVICE	2
MISSING/LOST PERSON	1
SUSPICIOUS ACTIVITY	3
THEFT	1
THREATS / HARRASSMENT / STALKIN	G 3
TRAFFIC COMPLAINT	8
VEHICLE CRASH	2
VEHICLE STOP	79
Z FOLLOW-UP	3
Grand Total	131

Citations

We issued the following citations , faulty equipment, and

Citation, Faulty Equipment, Warning	Count:
1301 (Title 75) - Registration and certificate of title required	3
1371 (Title 75) - Operation following suspension of registration	1
1543 (Title 75) - Driving while operating privilege is suspended or revoked	1
1786 (Title 75) - Required financial responsibility	3
3323 (Title 75) - Stop signs and yield signs	1
3362 (Title 75) - Maximum speed limits	10
4303 (Title 75) - General lighting requirements	3
4703 (Title 75) - Operation of vehicle without official certificate of inspection	2
Grand Total	24

warning cards in Fairfield Borough:



Offense and Arrest Summary Report

Printed On: 04/04/2024

Beginning Date: 03/01/2024

Ending Date: 03/31/2024

0

0

0

0

0

1

Total Group B Arrests

Total Arrests

0

0

0

1

Total Offenses		Classes	o Doto	100%		Arroe	t Reportii	na		
Total Offenses % change from last year	1 0	Clearanc Last year		100% 0	Group "A"	Adult	Juvenile	Unknown	Total	Arrests
Total Arrests	1	Hate Crir	ne Offenses						Arrests	Last Ye
% change from last year	0	Law Offic	cers Assaulted		Murder	0		0	0	
Group A Crime Rate per	22.30	Summan	y based report	ing 22.30	Negligent Manslaughter	0		0	0	
100,000 Population :	22.50	Crime Ra	te per 100,000		Justifiable Homicide Rape	0		0	0	
		Populatio	on :		Robbery	0		0	0	
Arrest Rate per 100,000 Population :	22.30				Aggravated Assault	0	-	0	0	
Offens	e Reporting				Burglary	0	0	0	0	
Ollens	e Reporting				Larceny	1	0	0	1	
Group "A"	Offenses	Offenses	Offenses Reported	Crime Annia A Demon	Motor Vehicle Theft	0		0	0	
	Reported	Cleared	Last Year	Crime Against Person	Arson	0		0	0	
Murder	0	0	0	0 - This year	Simple Assault	0		0	0	
Negligent Manslaughter	0	0	0	0 - Last year	Intimidation	0		0	0	
Justifiable Homicide	0	0	0	0 - Percent Change	Bribery	0		0	0	
Rape	0	0	0		Counterfeiting/Forgery	0		0	0	
Robbery	0	0	0		Vandalism	0		0	0	
Aggravated Assault	0	0	0		Drug/Narcotic Violations	0		0	0	
Burglary	0	0	0		Drug Equipment Violations	0		0	0	
Larceny	1	1	0	Crime Against Property	Embezzlement Extortion/Blackmail	0		0	0	
Motor Vehicle Theft	0	0	0	 This year 					-	
Arson	0	0	0	0 - Last year	Fraud	0		0	0	
Simple Assault	0	0	0	0 - Percent Change	Gambling	0		0	0	
Intimidation	0	0	0		Kidnapping	0		0	0	
Bribery	0	0	0		Pornography	0		0	0	
Counterfeiting/Forgery	0	0	0		Prostitution	0		0	0	
Vandalism	0	0	0		Sodomy	0		0	0	
Drug/Narcotic Violations	0	0	0	Crime Against Society	Sexual Assault w/Object	0		0	0	
Drug Equipment Violations	0	0	0		Fondling	0		0	0	
Embezzlement	0	0	0	0 - This year	Statutory Rape	0		0	0	
Extortion/Blackmail	0	0	0	0 - Last year	Stolen Property	0		0	0	
Fraud	0	0	0	0 - Percent Change	Weapons Law Violations	0		0	0	
Gambling	0	0	0		Human Trafficking,	0		0	0	
Kidnapping	0	0	0		Commercial Sex Acts	1				
Pornography	0	0	0		Human Trafficking, Involuntary Servitude	0	0	0	0	
Prostitution	0	0	0		Animal Cruelty	0	0	0	0	
Sodomy	0	0	0		Total Group A Arrests	1	0	0	1	1
Sexual Assault w/Object	0	0	0			<u> </u>			· ·	
Fondling	0	0	0		Group "B" Arrests					
Incest	0	0	0		Bad Checks	0		0	0	
Statutory Rape	0	0	0		Curfew/Vagrancy	0		0	0	
Stolen Property	0	0	0		Disorderly Conduct	0		0	0	
Weapons Law Violations	0	0	0		DUI	0		0	0	
Human Trafficking, Commercial Sex Acts	0	0	0		Drunkenness	0		0	0	
Human Trafficking, Involuntary	0	0	о		Family Offenses-nonviolent	0		0	0	
Servitude Animal Cruelty	0	0	0		Liquor Law Violations	0		0	0	
Animal Cruelty	0	0	U		Peeping Tom Runaways	0		0	0	

Note: Last years figures are provided for comparison purposes only.

FIRE/EMS/EMA REPORT



Fountain Dale Volunteer Department 1340 Old Waynesboro Road Fairfield, PA 17320 717-794-2021 Proudly serving our community since 1946

MONTHLY FIRE REPORT FOR FEBRUARY 2024

Breakdown of calls by type:

Building Fire	2
Vehicle Accident	1
Medical Assist	2
Good Intent	3
TOTAL	8

Notes: Working fire at SGI Minerals. Conveyor belt up on top of support tower used to move material. Quick knock down by Fire Department.

David Martin

Alar-

Fire Chief

cc: Carroll Valley Borough Hamiltonban Township Liberty Township

Fountain Dale Volunteer Fire Department

Fairfield, PA

This report was generated on 3/12/2024 9:07:17 PM

Incident Type Count per Station for Date Range

Start Date: 02/01/2024 | End Date: 02/29/2024

INCIDENT TYPE	# INCIDENTS
Station: 🛛	2
311 - Medical assist, assist EMS crew	2
324 - Motor vehicle accident with no injuries. 611 - Dispatched & cancelled en route	· · · · · · · · · · · · · · · · · · ·
# Incidents for	······································

Only REVIEWED incidents included.

emergencyreporting.com Doc Id: 857

×

FOUNTAIN DALE VOLUNTEER FIRE DEPT 2024 BY MONTH CALLS PER MUNICIPALITY

TOWNSHIP	JAN	FEB	MAR	APR	MAY	JUN	JULY	AUG	SEPT	ОСТ	NOV	DEC	TOTAL
HAMILTONBAN TOWNSHIP	2	2											4
LIBERTY TOWNSHIP	1	1											2
MONT ALTO BORO	0	0											0
WASHINGTON TOWNSHIP	3	1											4
CARROLL VALLEY BOROUGH	1	0											1
BOROUGH OF WAYNESBORO	0	0											0
FREDERICK COUNTY	3	2											5
WASHINGTON COUNTY	3	1											4
QUINCY TOWNSHIP	1	1											2
CUMBERLAND TOWNSHIP	1	0											1
GUILFORD TOWNSHIP	0	0											0
FAIRFIELD BOROUGH	0	0											0
FREEDOM TOWNSHIP	0	0											0
ANTRIM TOWNSHIP	0	0											0
FRANKLIN TOWNSHIP	0	0											0
STRABAN TOWNSHIP	0	0											0
TOTAL	15	8											23
,													



Fountain Dale Volunteer Department 1340 Old Waynesboro Road Fairfield, PA 17320 717-794-2021 Proudly serving our community since 1946

MONTHLY FIRE REPORT FOR MARCH 2024

Breakdown of calls by type:

Building Fire	2
Vehicle Accident	2
Medical Assist	3
Transfers	1
Unauthorized burn	1
Good Intent	<u>5</u>
TOTAL	14

Notes: Building fire of shed in Hamiltonban Township loss of \$4,000. We hosted a hazardous materials refresher class at our station. 22 people attended.

David Martin

Maria

Fire Chief

cc: Carroll Valley Borough Hamiltonban Township Liberty Township

Proudly serving our community since 1946

Fountain Dale Volunteer Fire Department

Fairfield, PA

This report was generated on 4/3/2024 4:03:34 PM

Incident Type and Street Name for Date Range

Incident Status: Reviewed | Start Date: 03/01/2024 | End Date: 03/31/2024

Incident Date

Address

Colleen Trail, Fairfield, PA 17320 03/02/2024 Sour Mash Trail, Fairfield, PA 17320 03/06/2024 Scott Road, Emmitsburg, MD 21727 03/11/2024 03/14/2024 Wolfsville Road, Myersville, MD 21773 Buchanan Trail East, Blue Ridge Summit, PA 17214 03/16/2024 E Eastern Blvd. North, Hagerstown, MD 21727 03/21/2024 03/21/2024 Jefferson Blvd, Hagerstown, MD 21790 Leiter Street, Leitersburg, MD 21740 03/24/2024 Midvale Road, Waynesboro, PA 17268 03/25/2024 03/27/2024 Orchard Road, Waynesboro, PA 17268 Country Club Road, Waynesboro, PA 17268 03/27/2024 Old Waynesboro Road, Fairfield, PA 17320 03/27/2024 03/28/2024 Old Waynesboro Road, Fairfield, PA 17320 Runkles Lane, Fairfield, PA 17320 03/29/2024

Incident Type

Medical assist, assist EMS crew Unauthorized burning Dispatched & cancelled en route Dispatched & cancelled en route Dispatched & cancelled en route Cover assignment, standby, moveup Motor vehicle accident with no injuries. Dispatched & cancelled en route Dispatched & cancelled en route Building fire Motor vehicle accident with injuries Medical assist, assist EMS crew Building fire

Lists the Incident Date, Street Name (including City, State, Zip), and Incident Type of incidents occurring within the given Date Range. Only Reviewed incidents are included.



FOUNTAIN DALE VOLUNTEER FIRE DEPT 2024 BY MONTH CALLS PER MUNICIPALITY

TOWNSHIP	JAN	FEB	MAR	APR	MAY	JUN	JULY	AUG	SEPT	ОСТ	NOV	DEC	TOTAL
HAMILTONBAN TOWNSHIP	2	2	5										9
LIBERTY TOWNSHIP	1	1	0										2
MONT ALTO BORO	0	0	0										0
WASHINGTON TOWNSHIP	3	1	3										7
CARROLL VALLEY BOROUGH	1	0	1										2
BOROUGH OF WAYNESBORO	0	0	0										0
FREDERICK COUNTY	3	2	2										7
WASHINGTON COUNTY	3	1	3										7
QUINCY TOWNSHIP	1	1	0										2
CUMBERLAND TOWNSHIP	1	0	0										1
GUILFORD TOWNSHIP	0	0	0										0
FAIRFIELD BOROUGH	0	0	0										0
FREEDOM TOWNSHIP	0	0	0										0
ANTRIM TOWNSHIP	0	0	0										0
FRANKLIN TOWNSHIP	0	0	0										0
STRABAN TOWNSHIP	0	0	0										0
TOTAL	15	8	14										37
		[

untain Dal	n Dale	untain Dale Volunteer Fire Department	er Fire D	epartm	ent		X	
iełd, PA								
report was	s generated	report was generated on 4/3/2024 4:07:54 PM	:54 PM					
ture Fires Time: 00:0	Property a	ture Fires Property and Content Loss for Incident for Date Range (Landscape) Time: 00:00 End Time: 23:00 Start Date: 03/01/2024 End Date: 03/31/2024	s for Incident f ate: 03/01/2024	or Date Rang	e Range (Landscape) Date: 03/31/2024		a mang na managang na mang na m	
	_	-		_				
OUNTY	FDID	INCIDENT #	DATE	ALARM	ADDRESS	INCIDENT TYPE	PROPERTY LOSS	CONTENT
Adams	010C3	2024-16330	03/27/2024	05:08:07	11340 Orchard Road	Building fire	\$0	\$0
Adams	010C3	2024-16799	03/29/2024	15:21:48	60 Runktes Lane	Building fire	\$1000	\$3000

swed incidents only. Incident Types 111, 112, 121, 122, 123 Only included.



COMMITTEE REPORTS

From:	Jeni Jarrell
To:	David A. Hazlett
Subject:	Parks & Rec Committee Openings
Date:	Thursday, March 28, 2024 2:12:29 PM

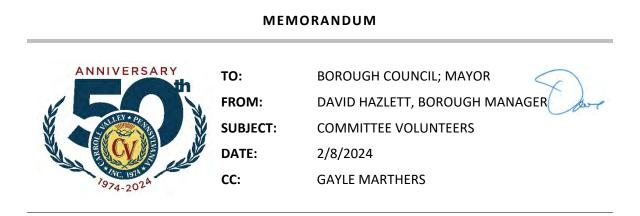
CAUTION: This email originated from outside of the organization. Do not click links or open attachments unless you recognize the sender and know the content is safe.

Hi Dave,

I've just spoken with Gayle regarding my interest in joining the Parks & Rec committee again. I am happily at a point in my life when I feel I am able to give the amount of time and energy needed to be a contributing member, and as you know this is a place I've enjoyed volunteering in the past, as have I enjoyed the rock star team at the Borough supporting it. I understand that there are more responsibilities that the committee is expected to fulfill and I would welcome the opportunity to be part of a new, more involved group.

If you'll have me, please let me know what you need from me to officially put myself at your service.

Thanks so much! Jeni Jarrell



Everyone,

We have received interest from the following individuals to take part on one of our committees:

- Michael Weary (Oak Trail) is interested in the Environmental Advisory Board.
- Sharon Eklund (address unknown) is interested in any assignment.

Planning Meeting 4/1/2024

- Approved March minutes
- Open to the public no public comments
- New Business
- Old Business
 - Long-Term Rentals Rules/Regulations
 - Focus of the meeting, less discussion this month as we're getting closer to being ready for Council.
 - Work-in-progress, nothing to recommend at this time.
 - o Chapter 22 Review
 - Work-in-progress, nothing to recommend at this time.
- Adjourned

Respectfully Submitted, Michael Wight, Chair

MEMORANDUM

ANNIVERSARY Vigration Control of	TO: FROM: SUBJECT: DATE: CC:	BOROUGH COUNCIL; MAYOR DAVID HAZLETT, BOROUGH MANAGER NEW PARK COMMITTEE 4/5/2024 GAYLE MARTHERS

The New Park Ad Hoc Committee met on April 4th. They discussed in great detail how to solicit and receive feedback from the public. Attached is a Survey/Questionnaire that they would like the Council's endorsement of before making the online survey available to the public.

Once the Council is comfortable with the survey, the plan is to provide electronic links to complete it online and also make paper copies available at the office. The Committee is hoping to be present outside of the municipal building on election day to encourage our residents to complete the survey. Carroll Valley Borough is embarking on an exciting journey to create a new community park, and we want our residents to play a pivotal role in shaping its development. To ensure a diverse range of perspectives, we are asking all Carroll Valley residents to complete a survey sharing their opinions on an initial list of ideas generated by the Community Park Ad Hoc Committee.

This survey is the first opportunity to gather public opinion. The Community Park Ad Hoc Committee will also be hosting a public session to hear your ideas during our next regular meeting. Please visit the borough office in person on Thursday, May 9, 2024 from 7-8pm to share any ideas you may have.

Please note, the purpose of this survey is intended to gain insight and ideas only. Amenities and ideas shared in this survey, or through written comments <u>are not guaranteed</u> to be part of the final park. All ideas are subject to budget and land constraints, as well as Carroll Valley Borough Council approval.

Responses to this survey will be accepted through April 30, 2024 and will be <u>limited to TWO</u> per household.

If you prefer to complete a printed version of this survey, you may pick one up at the following address: Carroll Valley Borough Office 5685 Fairfield Road Carroll Valley, PA 17320

Thank you! Members of the Community Park Ad Hoc Committee

*Denotes required question

DEMOGRAPHICS

1. What borough or township do you live in? *

Carroll Valley Borough Fairfield Borough Liberty Township Hamiltonban Township Other (______)

2. What is your home address:* _____

3. What is your age group? *

- 17 and under 18-34 35-54 55-74 75+
- 4. Please share your first and last name: ______
- 5. Please share your email address:

PARK AMENITY AND VISIT INFORMATION

6. Indicate the frequency which you and/or anyone in your household visited a Carroll Valley Park in the past year.*

			<u>6-12</u>	<u>13-20</u>	<u>20+</u>
	<u>0 Visits</u>	<u>1-5 Visits</u>	<u>Visits</u>	<u>Visits</u>	<u>Visits</u>
Carroll Commons					
Ranch Trail Commons					
Kay Sullivan Park					

7. Please indicate your level of interest for each of the following features to be included in a new Carroll Valley park.*

	Not	<u>Somewhat</u>	Very	
	Interested	Interested	Interested	<u>No Opinion</u>
Amphitheatre				
Bicycling Paths				
Bird Watching				
Cross Country Skiing				
Disc Golf Course				
Dog Park				

Fitness Trail		
Food Truck Court		
Indoor Sports Complex		
Launch Pad for Lake Maye		
Nature Center		
Open Play Fields		
Outdoor Sports Courts		
Outdoor Sports Fields		
Picnicking Areas		
Playground		
ADA/Sensory Stations		
Obstacle Course		
Standard Equipment		
Zipline		
Rental Space		
Indoor		
Outdoor Wedding		
Pavilion		
Stocked Fishing Areas		
Walking Tour with Stops		
Walking/Running Paths		

- 8. Please share any additional ideas you may have for this space that would be beneficial to the citizens of Carroll Valley Borough: ______
- 9. Please select the top 5 amenities you would like to see in the new park location.*
 - Amphitheatre
 - Bicycling Paths
 - Bird Watching
 - Cross Country Skiing
 - Disc Golf Course
 - Dog Park
 - Fitness Trail
 - Food Truck Court
 - Indoor Sports Complex
 - Launch Pad for Lake Maye
 - Nature Center
 - Open Play Fields
 - Outdoor Sports Courts
 - Outdoor Sports Fields
 - Picnicking Areas

- Playground ADA/Sensory Stations
- Playground Obstacle Course
- Playground Standard Equipment
- Playground Zipline
- Rental Space Indoor
- Rental Space Outdoor Wedding
- Rental Space Pavilion
- Stocked Fishing Areas
- Walking Tour with Stops
- Walking/Running Paths
- 10. Are you interested in receiving ongoing communications from Carroll Valley Borough regarding this park and other community activities?
 - Yes
 - No
- 11. Are you interested in volunteering in Carroll Valley programs or joining a Carroll Valley committee?
 - Yes
 - No

	MEMC	DRANDUM
ANNIVERSARY Vigration of the second s	TO: FROM: SUBJECT: DATE: CC:	BOROUGH COUNCIL; MAYOR HARRIS 50 TH COMMITTEE REQUEST FOR FUNDING 4/5/2024 DAVE HAZLETT; GAYLE MARTHERS

On behalf of the 50th Anniversary Ad Hoc Committee, I respectfully ask the Council to consider an appropriation of \$5,120 to fund entertainment and supplies for the day's program.

ADMINISTRATIVE BUSINESS

BOROUGH OF CARROLL VALLEY SUMMARY FINANCIAL REPORT: 1 thru 29 FEBRUARY2024

ACCOUNT	GENERAL FUND	SPECIAL EVENT	SANITARY SEWER	SINKING FUND	CAPITAL RESERVE	HIGHWAY AID (LF)	TOTAL FUNDS
	T	<u>г</u>	I				
	* 05 444 00	* 0.00	* 0.00	* 4 4 5 5 0	* 77.040.00	* ~ ~~	* 4.40.000.00
CHECKING ACCOUNT	\$65,444.00	\$0.00	\$0.00	\$145.50	\$77,310.32	\$0.00	\$142,899.82
INVESTMENTS	\$1,655,047.64	\$0.00	\$221,116.45	\$0.00	\$0.00	\$875,781.13	\$2,751,945.22
PETTY CASH	\$425.00	\$0.00	\$25.00	\$0.00	\$0.00	\$0.00	\$450.00
DUE FROM OTHER FUNDS	\$154,933.85	\$17,186.01	\$795,467.79	\$0.00	\$898,741.70	\$0.00	\$1,866,329.35
DUE TO OTHER FUNDS	\$1,195,177.90	\$15,749.82	\$541,458.18	\$0.00	\$113,083.82	\$0.00	\$1,865,469.72
LIABILITIES	\$20,769.70	\$0.00	\$0.00	\$0.00	\$1,125.00	\$0.00	\$21,894.70
NET BALANCE	\$659,902.89	\$1,436.19	\$475,151.06	\$145.50	\$861,843.20	\$875,781.13	\$2,874,259.97
TRANSACTIONS FOR PERIOD		I					
ADJUSTMENTS (SEE NOTE)							
ACTUAL REVENUES (+)	\$146,663.02	\$863.00	\$33,981.33	\$34,325.00	\$20,068.51	\$242,145.03	\$478,045.89
ACTUAL EXPENDITURÉS (-)	\$187,300.14	\$285.21	\$26,468.86	\$0.00	\$14,066.66	\$98.48	\$228,219.35
ENCUMBERED FUNDS (-)							\$0.00
NET TRANSACTION BALANCE	(\$40,637.12)	\$577.79	\$7,512.47	\$34,325.00	\$6,001.85	\$242,046.55	\$249,826.54
END OF PERIOD							
CHECKING ACCOUNT	(\$37,387.45)	\$0.00	\$0.00	\$34,470.50	\$77,566.47	\$0.00	\$74,649.52
INVESTMENTS	\$1,734,452.60	\$0.00	\$222,014.77	\$0.00	\$0.00	\$1,121,423.80	\$3,077,891.17
PETTY CASH	\$425.00	\$0.00	\$25.00	\$0.00	\$0.00	\$0.00	\$450.00
DUE FROM OTHER FUNDS	\$40,931.03	\$13,413.81	\$680,237.45	\$0.00	\$916,679.06	\$0.00	\$1,651,261.35
DUE TO OTHER FUNDS	\$1,094,112.72	\$11,399.83	\$419,613.69	\$0.00	\$125,275.48	\$0.00	\$1,650,401.72
LIABILITIES	\$25,042.69	\$0.00	\$0.00	\$0.00	\$1,125.00	\$0.00	\$26,167.69
NET BALANCE	\$619,265.77	\$2,013.98	\$482,663.53	\$34,470.50	\$867,845.05	\$1,121,423.80	\$3,127,682.63

Page No: 1

	Accts: GENERAL FUND to GENE t Type: All Checks	RAL FUND Rang Report Format:	e of Check Dates: 03/01/24 t Detail Check Type:		Manual: Y Dir Deposit: `	- Y
Check # Check Dat PO # Item	e Vendor Description	Amount Paid	Charge Account	Account Type	Reconciled/Void Ref Num Contract Ref Seq Acc	
GENERAL FUND 40670 03/12/24 V4-00175 1	GENERAL FUND ACTCOOO5 AC&T CO, INC. MS: Propane	612. 77	01-430-363	Expendi ture	52 20	-
V4-00176 1	Fuel & Diesel Fuel: Feb 2024	31. 32	Propane Gas 01-413-231	Expendi ture	21	1
V4-00176 2	Fuel & Diesel Fuel: Feb 2024	901.59	FUEL 01-410-231 FUEL	Expendi ture	22	1
V4-00176 3	Fuel & Diesel Fuel: Feb 2024	1, 466. 09	01-430-231 FUEL	Expendi ture	23	1
		3, 011. 77				
40671 03/12/24 V4-00169 1	ADAMSO20 ADAMS ELECTRIC COOPE STP: Sanders Rd. Pump Station		08-429-361 UTILITY SERVICE-ELECTRICITY	Expendi ture	52 8	1
V4-00170 1	STP: Country Club Trl: Pump	179.01	08-429-361 UTILITY SERVICE-ELECTRICITY	Expendi ture	9	1
V4-00171 1	Boro Office: February 2024	1, 396. 03 <u>3, 722. 4</u> 9	01-409-361 ELECTRI CI TY/HEAT	Expendi ture	10	1
40672 03/12/24 V4-00193 1	BARLEOO5 BARLEY SNYDER LLP ZHB: Fifty Properties	1, 815. 00	01-414-314 SPECIAL LEGAL SERVICES	Expendi ture	52 41	1
40673 03/12/24 V4-00188 1	BOYER010 BOYER & RITTER CPA Progress Bill: FY23 Audit	12, 000. 00	01-402-311 ACCOUNTING & AUDITING SERV.	Expendi ture	52 35	1
40674 03/12/24 V4-00168 1	COMMUOO5 COMMUNITY MEDIA OF S CVB Council Meeting: Feb 2024		01-400-330 Community Media Contract	Expendi ture	52 7	1
40675 03/12/24 24-00025 1	CONTRO10 CONTROLLED F.O.R.C.E defensive tactics training		01-410-460 CONTINUING EDUCATION/CONF.	Expendi ture	52 3	1
40676 03/12/24 24-00026 1	EXCALOO5 EXCALIBUR TOWING state inspections both 2023	106.00	01-410-250 VEHI CLE/EQUI PMENT MAI NT	Expendi ture	52 4	1
40677 03/12/24 V4-00183 1	GAYLEOO5 GAYLE MARTHERS D. D. Dance: Favors & Raffles	255. 21	04-496-200 Daddy/Daughter Dance	Expendi ture	52 30	
40678 03/12/24 V4-00187 1	GOVEROO5 GOVERNMENT MANAGEMEN Retainer for the month of Feb		01-404-131 Professi onal Servi ces - Gra	Expendi ture nts	52 34	1

April	3,	2024
01:44	PM	

Check # Check Dat PO # Item	te Vendor Description	Amount Paid	Charge Account	Account	t Type	Reconciled/Void Ref Num Contract Ref Seq Acc
GENERAL FUND		ntinued				
40679 03/12/24 V4-00191 1	KPI TEOO5 KPI TECHNOLOGY SEO Servi ces	3, 045. 36	01-413-440 CONTRACTED SERVICES-SEO	Expendi	ture	52 39
40680 03/12/24 V4-00185 1	LABOROO5 LABORATORY, ANALYTICAL STP: Testing February 2024	& BI OLO 292. 00	08-429-316 CONTRACT. SERVCS-LABORATORY	Expendi	ture	52 32
40681 03/12/24 V4-00192 1	METED005 MET-ED Street Light: Febraury 2024	87.30	01-434-361 ELECTRI CI TY	Expendi	ture	52 40
40682 03/12/24 24-00024 1	NULLSOO5 NULLS LIQUID CHLORINE 208 gal sodium hypochlorite	850. 60	08-429-222 OPERATI NG SUPPLI ES-CHEMI CAL	Expendi S	ture	52 2
40683 03/12/24 V4-00173 1	PAMUNO10 PA MUNICIPAL HEALTH INS April 2024: Major Medical, Den	SURANCE 9, 991. 78	01-401-196	Expendi	ture	52 12
	April 2024: Major Medical, Den		MAJOR MEDICAL INSURANCE 01-401-198	Expendi		13
	April 2024: Major Medical, Den	11, 654. 26	DENTAL/VISION INSURANCE 01-410-196	Expendi		14
	April 2024: Major Medical, Den	281.94	MAJOR MEDICAL INSURANCE	Expendi		15
	April 2024: Major Medical, Den	14, 156. 43	DENTAL/VISION INSURANCE 01-430-196	Expendi		16
	April 2024: Major Medical, Den		MAJOR MEDICAL INSURANCE 01-430-198	Expendi		17
			DENTAL/VISION INSURANCE	·		
V4-00174 6	April 2024: Major Medical, Den	1, 662. 48	08-429-196 MAJOR MEDICAL INSURANCE	Expendi		18
V4-00174 7	April 2024: Major Medical, Den 	106. 19 	08-429-198 DENTAL/VISION INSURANCE	Expendi	ture	19
40/04 00/10/04						50
40684 03/12/24 V4-00194 1		157.00	01-410-450 CONTRACTED SERVICES - EQUIP	Expendi MEN	ture	52 42
40685 03/12/24 V4-00181 1		1, 765. 30	01-404-130	Expendi	ture	52 28
V4-00182 1	Municipal Claims	97.60	SOLICITOR FEES 08-429-314	Expendi	ture	29
		1, 862. 90	LEGAL SERVICES-SEWER			
40686 03/12/24 V4-00166 1	SARAHOO5 SARAH GINN Notary Transfer: Sarah Ginn	24. 20	01-401-460 CONTINUING EDUCATION/SEMINA	Expendi RS	ture	52 5

Check # Check PO # It		e Vendor Description	Amount Paid	Charge Account	R Account Type	Reconciled/Void Ref Num Contract Ref Seq Acc
ENERAL FUND		GENERAL FUND Con	tinued			
40687 03/12/ V4-00186		SHEALOO5 SHEALERS SEPTIC SERVICE HT: February 2024		08-464-450 HT CONTRACTOR-CUR YR	Expendi ture	52 33
40688 03/12/ V4-00184		STACY005 STACY L. KRIETZ Office Cleaning: 2/25/24-3/9/	316.00	01-409-450 Contracted Sers-Custodi an	Expendi ture	52 31
40689 03/12/ V4-00172	/24 1	THEYOOO5 THE YORK WATER COMPANY Water: Svc 1/23/24-2/23/24	82. 01	01-409-365 WATER	Expendi ture	52 11
40690 03/12/ V4-00189	/24 1	TMOBI005 T-MOBILE Wireless Svc: 1/22/24-2/21/24	69.87	08-429-321 TELEPHONE SRVCS & INSTALLAT	Expendi ture	52 36
V4-00189	2	Wireless Svc: 1/22/24-2/21/24	69.87	01-401-321	Expendi ture	37
V4-00190	1	PL: Connection Card Data Plan	145.60	TELEPHONE SER & INSTALN 01-410-321 COMMUNI CATI ONS	Expendi ture	38
			285.34			
40691 03/12/ V4-00167	/24 1	TOSHI 005 TOSHI BA FI NANCI AL SERVI March 2024: Copi er Lease		01-401-375 EQUI PMENT LEASE	Expendi ture	52 6
40692 03/12/ 24-00014	/24 1	USABLOO5 USA BLUE BOOK Lab Supplies	895.25	08-429-221 LABORATORY SUPPLIES	Expendi ture	52 1
40693 03/12/ V4-00177	/24 1	WESTPOO5 WEST PENN POWER Street Lights	2, 415. 45	01-434-361 ELECTRI CI TY	Expendi ture	52 24
V4-00178	1	Ranch Pavilion: February 2024	114. 20	01-454-361	Expendi ture	25
V4-00179	1	14 Ranch Trl: Barn: Feb 2024	106.85	UTILITY SERVICE-ELECTRICITY 01-430-361	Expendi ture	26
V4-00180	1	14 Ranch Trl : February 2024	310. 56	ELECTRI CI TY 01-430-361 ELECTRI CI TY	Expendi ture	27
			2,947.06			
		ACSHAOO5 ACSHA PL: Membership Renewal	125. 00	01-410-420 DUES, SUBSCRI P & MEMBERSHI PS	Expendi ture	54 37
		ADAMSOO5 ADAMS COUNTY AUTO SUPPL Alternator and Wheel Sensor		01-437-376 IN-HOUSE UNEXPECT REPAIR -	Expendi ture VEH	54 2
		ADAMSO20 ADAMS ELECTRIC COOPERAT Jacks Mtn Bridge: Feb 2024		01-433-374 Hi Ghway Servi Ces/Si Gnals	Expendi ture	54 13

		e Vendor Description	Amount Paid	Charge Account		iled/Void Ref Nu ract Ref Seq A	
NERAL FUND)	GENERAL FUND Con	tinued				_
0696 ADAMS V4-00202		TRIC COOPERATIVE, IN Continued Pavilion: Feb 2024	247.48	01-454-361 UTILITY SERVICE-ELECTRICITY	Expendi ture	14	
V4-00203	1	Ski Run Trl: Feb 2024	44.25	01-454-361 UTILITY SERVICE-ELECTRICITY	Expendi ture	15	
V4-00204	1	MS BI dg: Feb 2024	118.14	01-430-361 ELECTRI CI TY	Expendi ture	16	
V4-00205	1	Trout Run Trl: Feb 2024	44.25	01-454-361 UTILITY SERVICE-ELECTRICITY	Expendi ture	17	
V4-00206	1	Street Lights	1, 681. 75	01-434-361 ELECTRI CI TY	Expendi ture	18	
			2, 185. 31				
0697 03/2	27/24	ADAMSO40 ADAMS COUNTY TAX CLAIM I	BUREAU			5	4
V4-00209	1	Parcel # 002-0123000	2, 010. 18	01-409-310 PROPERTY TAXES	Expendi ture	21	
V4-00210	1	Parcel# 005-0001000	281.85	01-409-310 PROPERTY TAXES	Expendi ture	22	
V4-00211	1	Parcel # 018-0016000	217.05	01-409-310 PROPERTY TAXES	Expendi ture	23	
V4-00212	1	Parcel # 047-0082000	372.60	01-409-310 PROPERTY TAXES	Expendi ture	24	
V4-00213	1	Parcel # 045-0055000	1, 707. 72	01-409-310 PROPERTY TAXES	Expendi ture	25	
			4, 589. 40				
0698 03/2	27/24	AMERIOO5 AMERICAN UNITED LIFE IN	S			5	4
V4-00220	1	Life & Disability Premium: Apr	249.59	01-401-197 LIFE/DISABILITY INSURANCE	Expendi ture	32	
V4-00220	2	Life & Disability Premium: Apr	120. 74	01-410-197 LIFE/DI SABI LI TY I NSURANCE	Expendi ture	33	
V4-00220	3	Life & Disability Premium: Apr	303.55	01-430-197 LIFE/DI SABI LI TY I NSURANCE	Expendi ture	34	
V4-00220	4	Life & Disability Premium: Apr	59.03	08-429-197 LIFE/DI SABILITY INSURANCE	Expendi ture	35	
			732.91				
0699 03/2	27/24	AQUATOO5 AQUATIC ENVIRONMENT CON	SULTANT			5	4
V4-00200	1	Lake Kay: Payment A	2, 233. 00	01-454-258 LAKE/DAM PREVENTATIVE MAINT	Expendi ture	12	
0700 03/2		CROUSOO5 CROUSE FORD MS11 Repair	210 67	01-437-378	Expendi ture	5-3	4
27 00021	I		517.07	OUT-SOURCE UNEXPECT REPAIR-		J	
0701 03/2 V4-00218		GAYLEOO5 GAYLE MARTHERS Easter Egg Hunt Prizes	30.00	04-495-200	Expendi ture	5. 30	4
				Egg Hunt			
0702 03/2 V4-00217		GDCITOO5 GDC IT Solutions PL: Dell Laptops	9, 465. 28	30-410-740 CAP PURCHASES-MAJOR EQUIP	Expendi ture	5. 29	4

April	3,	2024
01:44	PM	

Check # Check Dat PO # Item		Amount Paid	Charge Account	Account Type	Reconciled/Void Ref Num Contract Ref Seq Ac
GENERAL FUND	GENERAL FUND Cont	ti nued			
40703 03/27/24	GETTYOO5 GETTYSBURG TIMES				54
V4-00216 1	Legal Ad: Municibid	84.88	01-401-341	Expendi ture	28
V4-00219 1 Legal Ad: Park Ad Hoc Committe	Legal Ad: Park Ad Hoc Committe	60. 10	ADVERTI SI NG-GENERAL 01-401-341 ADVERTI SI NG-GENERAL	Expendi ture	31
		144. 98			
					-
40704 03/27/24 24-00027 1	HARRI005 HARRINGTON & SONS oil and filters for scag mower	57 30	01-454-253	Expendi ture	54 5
24-00027 1	off and fifters for scay nower	57.57	EQUIP - PREVENTATIVE MAINT	Experior ture	J
24-00028 1	Belts for EQMS5	38.00	01-430-251	Expendi ture	6
		05.00	EQUIP PARTS - PERIODIC REPL	AC	
		95. 3 <mark></mark> 9			
40705 03/27/24	HARRI 010 HARRI NGTON EQUI PMENT				54
24-00022 1	Hydraulic Hoses MS10	257.68	01-437-378	Expendi ture	4
			OUT-SOURCE UNEXPECT REPAIR-	VEH	
40706 03/27/24	KELLE005 KELLER ENGINEERS, INC.				54
V4-00214 1	WVTP Expansi on	5, 956. 69	08-429-602	Expendi ture	26
V/4 0001F 1	Chantan 04 Danart	00 74	CAPITAL CONST: Project #2 .74 08-429-313	Free and three	07
V4-00215 1 Chapter 94 Report	Chapter 94 Report	83.74	U8-429-313 ENGI NEERI NG SERVI CES-SEWER	Expendi ture	27
		6, 040. 43	ENGINEERING SERVICES SEWER		
40707 03/27/24 V4-00229 1	KEYSTOO5 KEYSTONE MUNICIPAL INSUF 3 of 4 KMIT WC 2024		01-486-151	Expendi ture	54 45
V4-00229 I	5 01 4 KWIT WC 2024	5,655.00	WORKERS COMP-CUR YEAR	Experior ture	40
40708 03/27/24	KILMEOO5 KILMER INSURANCE AGENCY	4 004 00	01 407 050	Frank Balance	54
V4-00198 1	Professional Liability: 2-2	4, 296. 00	01-486-352 PROPERTY INS/COMPUTER EQUIP	Expendi ture	10
V4-00199 1	Commerical Package: 2-2	11, 394. 00	01-486-352	Expendi ture	11
			PROPERTY INS/COMPUTER EQUIP	I	
		15, 690. 00			
40709 03/27/24	MARKLOO5 MARKL SUPPLY COMPANY				54
	PL: Department Gun	878.00	30-410-750	Expendi ture	43
			MINOR MACHINERY AND EQUIPME	NT	
40710 03/27/24	MGLPROO5 MGL PRINTING SOLUTIONS				54
	Utility Billing Post Card Stoc	682.00	08-429-220	Expendi ture	1
			OPERATING SUPPLIES-GENERAL		
10711 02/27/24	PECKS005 PECKS SEPTIC SERVICE, LL	C			54
	STP: Sludge Removal /Disposal		08-429-317	Expendi ture	8
V4-00170 1 3		CON	CONTRACT. SERVCS-LAB/SLUDGE	·	Ŭ
V4-00197 1 ST	STP: Sludge Removal/Disposal	2, 530. 00	08-429-317	Expendi ture	9
		3, 162. 50	CONTRACT. SERVCS-LAB/SLUDGE		

Check # Che P0 #		te Vendor Description	Amount Paid	Charge Account	Re Account Type	econciled/Void Ref Num Contract Ref Seq Acc
GENERAL FUN 40712 03/ V4-00224	/27/24			08-429-300 OTHER SERVICES AND CHARGES	Expendi ture	54 39
40713 03/ V4-00208			65.62	01-409-310 PROPERTY TAXES	Expendi ture	54 20
V4-00223	31	Parcel # 43002-0071000	623.35 688.97	01-409-310 PROPERTY TAXES	Expendi ture	38
40714 03/ V4-00226		PSAB0005 PSAB Municipal Police Dept. Supervi	75.00	01-410-460	Expendi ture	54 41
V4-00226	62	Municipal Police Dept. Supervi	75.00	CONTINUING EDUCATION/CONF. 01-400-460	Expendi ture	42
V4-00228	81	Random Testing: 1/29/24	106. 36 	CONTINUING EDUCATION/CONF. 01-430-302 COMMERCIAL LICENSES	Expendi ture	44
40715 03/ V4-00230		PWIINOO5 PWI INCORPORATED Fuel System Software Upgrade		30-430-740 CAPI TAL PURCHASES	Expendi ture	54 46
40716 03/ 24-00029		SMITHOO5 ATLANTIC TRACTOR - CH/ filters for EQMS5		01-430-253 EQUIP - PREVENTATIVE MAINT	Expendi ture	54 7
40717 03/ V4-0022		STACY005 STACY L. KRIETZ Office Cleaning: 3/10/24-3/23	316.00	01-409-450 Contracted Sers-Custodi An	Expendi ture	54 36
40718 03/ V4-00207		TREYSOO5 TREYSTA TECHNOLOGY MAN IT Support: April 2024		01-407-321 INTERNET/WEB SITE CHARGES	Expendi ture	54 19
40719 03/ V4-00225		USABLOO5 USA BLUE BOOK Lab Supplies	31.45	08-429-221 LABORATORY SUPPLIES	Expendi ture	54 40
Checking Ad		Total sPai dVoi dChecks:500irect Deposit:00Total:500	Amount P 138, 783 	3.46 0.00 0.00 0.00		
Report Tota		Paid Checks:Void 0Checks:500irect Deposit:00Total:500	Amount P 138, 783 0 138, 783	3.46 0.00 0.00 0.00		

Totals by Year-Fund Fund Description	Fund	Expend Total	Revenue Total	G/L Total	Total
·		1			
GENERAL FUND	4-01	103, 991. 13	0.00	0.00	103, 991. 13
SPECIAL EVENT FUND	4-04	285. 21	0.00	0.00	285. 21
SANI TARY SEWER FUND	4-08	20, 440. 46	0.00	0.00	20, 440. 46
CAPITAL RESERVE FUND	4-30	14, 066. 66	0.00	0.00	14, 066. 66
Total Of	All Funds:	138, 783. 46	0.00	0.00	138, 783. 46

Totals by Fund					
Fund Description	Fund	Expend Total	Revenue Total	G/L Total	Total
GENERAL FUND	01	103, 991. 13	0.00	0.00	103, 991. 13
SPECIAL EVENT FUND	04	285. 21	0.00	0.00	285. 21
SANI TARY SEWER FUND	08	20, 440. 46	0.00	0.00	20, 440. 46
CAPITAL RESERVE FUND	30	14, 066. 66	0.00	0.00	14, 066. 66
Total Of	All Funds:	138, 783. 46	0.00	0.00	138, 783. 46

Carroll Valley Borough Breakdown of Expenditure Account Current/Prior Received/Prior Open

Fund Description	Fund	Current	Prior Rcvd	Prior Open	Paid Prior	Fund Total
GENERAL FUND	4-01	103, 991. 13	0.00	0.00	0.00	103, 991. 13
SPECIAL EVENT FUND	4-04	285. 21	0.00	0.00	0.00	285. 21
SANI TARY SEWER FUND	4-08	20, 440. 46	0.00	0.00	0.00	20, 440. 46
CAPITAL RESERVE FUND	4-30	14, 066. 66	0.00	0.00	0.00	14, 066. 66
Total Of All	Funds:	138, 783. 46	0.00	0.00	0.00	138, 783. 46

INTEROFFICE MEMORANDUM

NLLEY * PEN	TO:	BOROUGH COUNCIL
	FROM:	GAYLE R. MARTHERS, BOROUGH SECRETARY
	SUBJECT:	MATERIALS BID OF 2024
Z LL LES	DATE:	4/5/2024
* INC. 1974 *	CC:	FILE

Attached are the bid tabulations from the Bid Opening of April 3, 2024, for your review. Per Borough Code you may reject any or all bids. If you reject a bid, I ask that you take action to approve the advertisement for re-bid of the material whose bid was rejected.

A single bid was received for the following items:

- Line Painting:
 - o Item #1: Four (4) inch yellow traffic line from Alpha Space Control
 - o Item #2: Four (4) inch white fog line from Alpha Space Control
- Seal Coating:
 - o Item #3: Single-Seal Coating for continuous full-road width from Russell Standard
 - o Item #4: Single-Seal Coating for partial-road width (Bar Patching) from Russell Standard
- Fuel Oils:
 - o Item #7: Liquid Propane from AC&T

Action Requested: I ask that you take action to award a contract at this time to Alpha Space Control for Line Painting; Russell Standard for Seal Coating and AC&T for Liquid Propane as the sole responsible bids received for the materials identified.

Two bids were received for Aggregate; both bids are considered responsible. I would ask that you consider awarding contracts both companies. The lower of the two bids are highlighted for each item; each company would be awarded the contract for the items where they are specified as the lowest bidder.

Action Requested: I ask that you take action to award a contract at this time to New Enterprise Stone for Item #'s: 1, 4, 11, 13, 14, and 15. I further ask that you take action to award a contract at this time to Specialty Granules for Item #'s: 2, 3, 5, 6, 7, 8, 9, 10, and 12.

The following items did not receive bids:

- Item #5: Gasoline
- Item #6: Diesel Fuel

Action Requested: I ask that you take action to approve the advertisement for re-bid of Gasoline and Diesel Fuel.

BID OPENING Carroll Valley Borough TABULATION OF BIDS RECEIVED 04/03/2024

		TABOLA			0/2024		2023 Cont	ract
							Awarded	
	LINE PAINTING	Feet	BIDDER	Unit Price	Total Price		/ Warded	Unit Price
1	Double Four (4) Inch Yellow Traffic Line with Reflective Glass Beading	25,000	Alpha Space Control	\$0.18000	\$ 4,500.00		Alpha Space Control	0.17000
2	Single Four (4) Inch White Fog Line with Reflective Glass Beading	15,000	Alpha Space Control	\$0.09000	\$1,350.00		Alpha Space Control	0.08500
	Bid Bonds Attached to All Bids Received							
	SEAL COATING	Square Yards	BIDDER	Unit Price	Total Price			Unit Price
3	Single-Seal Coating for continuous full-road width @ Various Locations with Bidder Supplying ALL equipment, labor and materials. ***Placement will be the Full-Width of the road	40,000	Russell Standard	\$ 1.830	\$ 73,200.00		Russell Standard	1.870
4	Single-Seal Coat Patching for areas less than 500 sq yds @ Various Locations with Bidder Supplying ALL equipment, labor and materials. ***Placement will be the Partial-Width of the road commonly referred to as "Bar-Patching"	15,000	Russell Standard	\$ 2.230	\$ 33,450.00		Russell Standard	2.270
	Bid Bonds Attached to All Bids Received							
	FUEL OILS	GALLONS	BIDDER		Fixed mark-up se in the LRP	\$/gal @ time of Bid: NOT A FIXED PRICE	Fixed Mark-up for of Contra	Duration oct
5	Regular Unleaded Gasoline 87 Octane Minimum	7,500	No Bid Received				No Bid Rec	eived
6	Diesel Fuel (Ultra Low Sulfer) (15ppm)	10,000	No Bid Received				No Bid Rec	eived
		GALLONS	BIDDER	Allowance:	Price/gallon @ time of Bid:	Fixed Price for Duration of Contract	Fixed Price for of the Cont	Duration tract
7	Liquid Propane	4,000	AC&T	\$	-	\$ 1.7990	AC&T	1.949
	Bid Bonds Attached to All Bids Received							

BID OPENING - April 3, 2024 Carroll Valley Borough TABULATION OF BIDS RECEIVED

TABU	LATION OF BIDS RECE	IVED							2022	BID'S	
				LOADED	AT PLANT	DELIVERE	D ON SITE	1	oaded		elivered
	AGGREGATE	TONS	BIDDER	Unit Price	Total Price	Unit Price	Total Price	U	nit Price	U	nit Price
1	ASSHTO # 4	500	New Enterprise Stone		\$ 8,350.00	<mark>\$ 23.08</mark> \$	11,540.00	\$	16.50	\$	22.72
-		500	Specialty Granules	NO BID	\$-	NO BID \$	-		NO BID		NO BID
-			New Enterprise Stone	\$ 16.70	\$ 8,350.00	\$ 23.08 \$	11,540.00	\$	16.05	\$	22.72
2	ASSHTO # 3	500	Specialty Granules	<mark>\$ 12.00</mark> \$	\$ 6,000.00	<mark>\$ 17.35</mark> \$	8,675.00	\$	12.00	\$	17.10
			New Enterprise Stone	\$ 16.45	\$ 8,225.00	\$ 22.83 \$	11,415.00	\$	15.80	Ś	22.47
3	ASSHTO # 57	500	Specialty Granules		\$ 6,500.00	\$ <u>18.35</u> \$	9,175.00	\$	13.00	\$	18.10
							,				
4	ASSHTO # 67	500	New Enterprise Stone		\$ 8,225.00	\$ 22.83 \$	•	\$	16.25	\$	22.92
			Specialty Granules	NO BID	\$-	NO BID \$	-		NO BID		NO BID
5	ASSHTO # 10	500	New Enterprise Stone	\$ 11.90	\$ 5,950.00	\$ 18.28 \$	9,140.00	\$	10.00	\$	16.67
5	A33110 # 10	300	Specialty Granules	<mark>\$ 9.00</mark> \$	\$ 4,500.00	<mark>\$ 14.35</mark> \$	7,175.00	\$	9.00	\$	14.10
			New Enterprise Stone	\$ 20.55	\$ 60,129.30	\$ 26.93 \$	78,797.18	Ś	19.40	Ś	26.07
6	Anti-Skid	2,926	Specialty Granules		\$ 51,205.00	\$ 22.85 \$,	\$	17.50	\$	22.60
	2A Sub-Base	6,600	New Enterprise Stone		\$ 80,520.00	\$ 18.58 \$	122,628.00	\$	12.00	\$	18.67
7			Specialty Granules New Enterprise Stone		\$ 41,250.00 \$ 80,520.00	<mark>\$ 11.60</mark> \$ \$ 18.58 \$	76,560.00 122,628.00	\$ \$	6.50 12.00	\$ \$	11.60 18.67
	2RC Sub-Base	6,600	Specialty Granules		\$ 80,320.00 \$ 41,250.00	\$ 11.60 \$		ş Ş	6.50	\$ \$	11.60
						-		Ŷ	0.00	Ŷ	11100
8	Crushed Aggregate	1,100	New Enterprise Stone		\$ 13,420.00	\$ 18.58 \$,	\$	12.00	\$	18.67
			Specialty Granules	<mark>\$ 6.25</mark> \$	\$ 6,875.00	<mark>\$ 11.60</mark> \$	12,760.00	\$	6.50	\$	11.60
9	Gabion Stone	500	New Enterprise Stone	\$ 18.75	\$ 9,375.00	\$ 26.13 \$	13,065.00	\$	17.00	\$	24.67
9	Gabion Stone	300	Specialty Granules	<mark>\$ 14.00</mark> \$	\$ 7,000.00	<mark>\$ 19.35</mark> \$	9,675.00	\$	14.00	\$	19.10
			New Enterprise Stone	\$ 23.70	\$ 11,850.00	\$ 36.93 \$	18,465.00	\$	21.00	\$	34.69
10	Rip-Rap	500	Specialty Granules		\$ 9,500.00	\$ 24.35 \$		\$	17.00	\$	25.10
11	Cold Patch	25	New Enterprise Stone		\$ 3,875.00	\$ 161.38 \$	4,034.50	\$	151.00	\$	157.67
			Specialty Granules	NO BID		NO BID			NO BID		
12	ASSHTO # 8	3,300	New Enterprise Stone	<mark>\$ 20.55</mark> \$	\$ 67,815.00	<mark>\$ 26.93</mark> \$	88,869.00	\$	19.40	\$	26.07
12		3,300	Specialty Granules	NO BID		NO BID		\$	16.50	\$	21.60
			New Enterprise Stone	<mark>\$ 33.40</mark> \$	\$ 3,674.00	<mark>\$ 42.58</mark> \$	4,683.80	\$	31.60	Ś	41.20
13	ASTM-33 Sand	110	Specialty Granules	NO BID	ç 3,074.00	NO BID	4,005.00	Ŷ	NO BID	Ŷ	NO BID
14	Ballfield Sand Mix	220	New Enterprise Stone		\$ 8,800.00	\$ 49.18 \$		\$	37.50	\$	47.10
			Specialty Granules	NO BID	\$-	NO BID \$	-		NO BID		NO BID
15	Bank Sand	165	New Enterprise Stone	<mark>\$ 31.90</mark> \$	\$ 5,263.50	<mark>\$ 41.08</mark> \$	6,778.20	\$	30.20	\$	39.80
12	Dallk Sdilu	201	Specialty Granules		\$ -	NO BID \$	-		NO BID		NO BID

REQUEST FOR BIDS

Sealed bids will be solicited by the Borough of Carroll Valley, Adams County, Pennsylvania; for the item below.

1. The requirements of gasoline and diesel fuel.

The quantities for these items are reflected on the actual bid forms. Quantities specified are in the bid process for the sole purpose of obtaining a unit price. The public body shall not be penalized if actual use is more or less than quantities reflected on the bid sheets.

Copies of the uniform bidding blank with specifications and related information can be obtained from the Carroll Valley Borough Office email; <u>gayle@carrollvalley.org</u> or phone; 717-642-8269.

Bids will be publicly opened and recorded by the staff or representatives of the public body on Wednesday, May 8, 2024 at 11:00 A.M. by the Carroll Valley Borough Staff.

Bid awards will be made at an official public meeting of the Borough of Carroll Valley, 5685 Fairfield Road, Carroll Valley on Tuesday, May 14, 2024. All bids shall be enclosed in sealed envelopes marked as required by the specifications and shall be submitted to the Secretary of The Borough of Carroll Valley no later than 11:00 A.M. on Wednesday, May 8, 2024.

The public body reserves the right to reject any or all bids.

THE BOROUGH OF CARROLL VALLEY Gayle R. Marthers Borough Secretary

MEMORANDUM

ANNIVERSARY Joya 2024	то:	BOROUGH COUNCIL; MAYOR
	FROM:	DAVE HAZLETT
	SUBJECT:	FISHING DERBY REQUEST FOR ADDITIONAL FUNDS
	DATE:	4/5/2024
	CC:	GAYLE MARTHERS

I received a request from Councilmember Cody Gilbert asking the Council to consider an additional appropriation of \$2,500 toward the Trout Fishing Derby. Mr. Gilbert stated that the \$2,500 would be used to purchase Trout, to supplement the Trout being donated by McSherrystown Fish and Game from the Fairfield Area School District hatchery.

The original appropriation for this event is \$500 for prizes.

UNFINISHED BUSINESS



April 3, 2024

Memorandum

To: Carroll Valley Borough Council

From: GMS Funding Solutions (GMS)

DCED - GREENWAYS, TRAILS AND RECREATION PROGRAM (GTRP)

Carroll Valley Borough Trail Project

Award: \$212,000

On Jan. 16, 2024, the Borough was notified that it received the full request of \$212,000 for its GTRP grant application. The scope of work includes the construction of a 4,750-linear-foot trail at the project site (located between Deer Trail to the north, Fairfield Road (state Route 116) to the east, Skylark Trail to the south, and Veronica Trail to the west). The fully executed grant agreement was received on Feb. 26, 2024. The grant expires on June 30, 2027.

Next Steps: The Borough should begin design of the project and, once designed, competitively bid the project to begin work. When invoices and proofs of payment for design and construction costs are available, forward them to GMS to submit reimbursement requests.

H2O PA – WATER SUPPLY, SANITARY SEWER, AND STORM WATER PROJECTS (H2O)

Wastewater Treatment Plant Upgrades

Award: \$700,000

The fully executed second amendment for the H2O grant was received on Jan. 30, 2024. It extends the expiration date to June 30, 2025. The second reimbursement request, which includes the first invoice for Hickes Associates of \$123,300, was submitted to the state on March 21, 2024. GMS is addressing a follow-up question received from the reviewer.

Next Steps: The Borough should forward all engineering and Hickes Associates invoices and proof of payments to GMS. GMS will draft and submit the third reimbursement request once necessary invoices and proofs of payment are received.

PENNVEST

Wastewater Treatment Plant Upgrades

Award: \$5,452,398 (loan)

The interest rate is 1.743 percent for years 1-5 and 2.179 percent for years 6-20. Loan signing occurred on Nov. 16, 2023. GMS drafted the first reimbursement request on Feb. 2, 2024, for legal services in the

amount of \$34,325. The Borough received notice of disbursement of funds on March 20, 2024, which triggers the interest payments.

Next Steps: Once the H2O grant is fully drawn down, PENNVEST reimbursement request submissions will begin for the construction costs.

STATEWIDE LOCAL SHARE ACCOUNT (LSA)

Carroll Commons Park Improvements

Request: \$276,000

The scope of work for the Statewide LSA includes construction of a pickleball court and relocated/expanded lighting, ADA compliant bathrooms, butterfly garden, EV charging stations, and installation of security cameras at the Carroll Commons Park. The grant application was submitted on Nov. 30, 2023, along with letters of support from Rep. Moul and Sen. Mastriano. It is anticipated that awards will be made in late 2024, and GMS will continue to monitor this timeframe.

Next Steps: GMS to monitor for when in 2024 awards will be announced. GMS will work with the Borough for any follow-up to the elected officials.

COVID-19 ARPA STATE AND LOCAL FISCAL RECOVERY FUNDS (SLFRF)

Award: \$206,303.02 (first tranche); \$206,303.02 (second tranche)

The next SLFRF report is due on April 30, 2024. The portal opened on April 1, 2024. GMS emailed the Borough to set up a time to review and submit the report prior to the deadline.

Next steps: GMS is coordinating submission with the Borough.

PROJECTS/PROGRAMS TO MONITOR

- Sports complex and recreation area construction on Borough-owned property along Routes 16 and 116 — planning document and construction of project. Adams County Parks, Rec and Greenspace Grant Program is a potential grant program to cover the study. There is a \$25,000 max request and a 70 percent match requirement. The applications are due September 1, 2024, and awarded the following January.
- Traffic light at the intersection of Routes 16 and 116
- Electric Vehicle Charging Stations (*if Statewide LSA is not awarded or a smaller award is received*)
- Water line extension along Country Club Trail
- Solar and/or alternative energy potential project

NEW BUSINESS

BOROUGH OF CARROLL VALLEY ADAMS COUNTY, PENNSYLVANIA

ORDINANCE NO.

AN ORDINANCE OF THE COUNCIL OF THE BOROUGH OF CARROLL VALLEY, ADAMS COUNTY, PENNSYLVANIA AMENDING VARIOUS SECTIONS OF THE CARROLL VALLEY ZONING ORDINANCE TO CREATE A TRANSITIONAL DENSITY RESIDENTIAL OVERLAY (TRDO) DISTRICT

WHEREAS, Article VI of the Pennsylvania Municipalities Planning Code entitled 'Zoning' 53 P.S. §10601 et seq., authorizes the Borough to enact, amend and repeal Zoning Ordinances within the Borough; and

WHEREAS, Section 609 of the MPC, 53 P.S. §10609, sets forth the procedures for zoning ordinance amendments; and

WHEREAS, the Borough of Carroll Valley Zoning Ordinance, codified as Chapter 27 of the Borough of Carroll Valley Code of Ordinances, was amended on May 10, 2022 (the "Zoning Ordinance"); and

WHEREAS, Borough Council desires create a Transitional Density Residential Overlay District (TRDO); and

WHEREAS, the Borough Council for the Carroll Valley Borough deems it to be in the best interest and general welfare of the citizens and residents of the Borough to update and amend certain provisions of the Zoning Ordinance.

NOW THEREFORE BE IT ENACTED AND ORDAINED, by the Council of the Borough of Carroll Valley, Adams County, Pennsylvania, that the Zoning Ordinance is hereby amended as follows:

SECTION 1: Section 201 of the Chapter 27 of the Carroll Valley Borough Code of Ordinances (the "Code"), entitled "Definitions", shall be amended to add the following to the list of definitions:

Cluster Residential Lot

Designated parcels of land, smaller than otherwise permitted in the district in which the parcels are located, established by the subdivision of a tract of land greater than 10 acres, which may be developed as a grouping of single-family residences located to minimize adverse impacts on surrounding environmental features and to provide access to and views of surrounding open land.

Perimeter Buffer

An Open Space buffer located along the perimeter of a cluster residential development and providing a separation between all dwelling units, interior roadways (with the exception of the main access road), parking areas and other impervious surfaces within the cluster development from adjacent parcels and existing Township roadways.

SECTION 2: Section 300 of Chapter 27 of the Carroll Valley Borough Code of Ordinances (the "Code"), entitled "Purpose" shall be amended by adding the following to the list of zoning districts:

TRDO Transitional Density Residential Overlay

SECTION 3: Section 301 of Chapter 27 of the Code, entitled, "Zoning Map", shall be amended by replacing the Carroll Valley Borough Zoning Map with the revised Zoning Map creating and depicting a Transitional Density Residential Overlay District, attached hereto and incorporated herein as Exhibit "A".

SECTION 4: Article VI of Chapter 27 of the Code, entitled "Residential Low Density (R2) District", shall be amended by adding the following:

TRANSITIONAL DENSITY RESIDENTIAL OVERLAY (TRDO) DISTRICT

Section 603: Statement of Legislative Intent

A. <u>Provide for limited high density single family residential communities utilizing cluster</u> <u>style design techniques providing a density transition between zones of lower and higher</u> <u>density.</u>

Section 604: Use Regulations

- A. Uses permitted within the R2 District are permitted within the TDRO District, in accordance with the provisions of Section 601 herein.
- B. Cluster Residential Lots shall be permitted by right in the TDRO District, subject to the provisions contained within this Chapter.

Section 605: Dimensional Requirements

- A. All uses permitted within the R2 District, except Cluster Residential Lots, shall comply with all applicable dimensional requirements set forth in Section 602 herein.
- B. Cluster Residential Lots shall comply with the requirements of the following table:

Minimum Lot Area	6000 square feet
Minimum Lot Width	60 feet ¹
Minimum Front Setback	20 feet

¹Cul de sac lot width measured at a uniform building setback line.

Minimum Side Setback	Total: 15 feet; Minimum per side: 5 feet
Minimum Rear Setback	20 feet
Maximum Lot Coverage	Sixty percent (60%)
Minimum Vegetative Coverage	Forty percent (40%)
Maximum Building Height	35 feet
Minimum Dwelling Unit Livable Floor Area	N/A

Section 606: General Development Standards

Any development, whether proposed initially or cumulatively, on a parcel existing as of the effective date of this Ordinance, and involving five (5) or more dwelling units, shall comply with the following general developmental standards.

- A. **Open Space:** Where a parcel is proposed for development, an integrated open space area shall be provided. The open space area shall meet the following requirements:
 - 1. Area: A minimum of thirty percent (30%) of the parcel shall be devoted to open space.
 - 2. Lands Contributing to Open Space: Open space may include areas dedicated to recreational purposes, natural area, important environmental features, and perimeter buffers. Stormwater management facilities, private yards, and common lands surrounding residential uses (for example, land surrounding a dwelling unit organized as a condominium) are specifically excluded from being included as open space.
 - 3. Use: Open space shall be designated for common use and enjoyment of the residents of the development. Active and passive recreation areas shall specifically be permitted within open space areas.
 - 4. **Proximity to Dwelling Units:** A minimum of sixty-five percent (65%) of the dwelling units within the development shall abut an open space area.
 - 5. **Trail System:** Within the open space area, a pedestrian trail system shall be provided that meets the following standards.
 - i. The trail system shall be designed so that a residence can use the trail system to access all portions of the development, specifically including the designated recreation area.
 - ii. The trail system shall be provided with a stable surface that meets accessibility standards. Such stable surface may include paving, but may also include other surfaces such as crusher fines and boardwalks that form a firm and stable trail surface.
 - iii. The trail system shall be designed so that it can be extended to other existing or planned trail systems on adjoining or surrounding properties.

- 6. **Open Space Ownership**: Ownership of designated open space within a development shall comply with one of the following ownership options:
 - i. Fee Simple Dedication to the Borough: All or a portion of the open space areas may be offered for dedication to the Borough. Should the Borough agree to accept dedication of the open space areas, there shall be no cost of acquisition to the Borough, and the Borough shall agree to accept and maintain any existing or proposed facilities within the open space areas.
 - ii. Homeowners' Association: Open space areas may be held in common ownership subject to all of the provisions for homeowners' associations as set forth in relevant state law and regulations.
 - iii. Private, Non-Profit Conservation Organization: Open space areas may be transferred by fee simple title to a private, non-profit organization. Should this option be utilized, the open space areas shall be subject to a recorded conservation easement providing that the open space areas will be permanently maintained as open space areas and any existing or proposed facilities within the open space shall be maintained by the private, non-profit organization. The conservation easement shall provide that the Borough may enforce the provisions of the conservation easement and require the private, non-profit organization to maintain said open space area and any existing or proposed facilities within the open space area.
 - iv. Non-Common Private Ownership: Open space areas within development may be transferred to non-common private ownership, provided that a conservation easement consistent with the provisions of subsection (iii) above is established.
 - v. Combination of Ownership Options: A combination of ownership options may be utilized.
- 7. **Open Space Maintenance**: Maintenance of open space areas within a development shall comply with the following standards:
 - i. Maintenance responsibility of the open space areas shall be borne by the designated owner(s) of said open space areas. However, any required conservation easement shall afford the Borough the ability to conduct open space maintenance should the designated owner(s) fail to do so.
 - ii. At the time of Preliminary Plan submission in accordance with the applicable requirements of the Carroll Valley Borough Subdivision and Land Development Ordinance, a Maintenance Plan for the designated open space area shall be submitted. Such plan shall include the following:
 - 1. Schedule of regular and periodic operation and maintenance activities for each component of the open space area.
 - 2. Estimate of annual costs for the open space area operation and maintenance activities.
 - 3. Estimate of other annual costs associated with the open space area. These may include, but are not limited to, staffing and insurance costs.
 - 4. Estimate of costs of potential long-term capital improvements that are shown on the Preliminary Plan that will not be constructed as

part of the Final Land Development Plan and are to be made by the owner of the open space area in the future, if any, and the means for funding said improvements.

- iii. In the event that the owner(s) neglect to maintain the open space area and associated facilities in a manner consistent with the conservation easement and/or the Maintenance Plan, upon thirty (30) days' prior written notice to the owner, the Borough may enter the premises to take corrective actions, including regular and periodic maintenance. Any costs associated with such corrective actions shall be assessed against the open space area property as a municipal lien.
- B. **Residential Neighborhood Buffer:** Where a parcel proposed for development abuts an existing residential neighborhood, an open space perimeter buffer shall be established in accordance with the following standards:
 - 1. The buffer shall begin at the property line and be a minimum of fifty (50) feet in width, measured inward from the property line.
 - 2. The buffer shall be vegetated, and existing vegetation within the buffer shall, at a minimum, be maintained.
 - i. Where the buffer area is forested, the retention of existing forested vegetation can be applied to the requirements of the Forested Land Overlay (FLO) District of Article XII.
 - ii. Where the buffer area lies within an area subject to the Riparian Buffer Overlay (RBO) District, and where the restoration of the riparian buffer is proposed through the planting of trees, said restoration can be applied to the requirements of the RBO District.
- C. Lot Frontage: All lots shall front on, and be provided access from, a new street within the development. Under no circumstances shall new lots be permitted to be provided access from an existing street.

SECTION 5. Repealer. All provisions of previous Ordinances of Carroll Valley Borough which are contrary to this Ordinance are expressly repealed.

SECTION 6. Savings Clause. In all other respects, the Code of the Borough of Carroll Valley shall remain as previously enacted and ordained.

SECTION 7. Severability. The provisions of this Ordinance are declared to be severable, and if any section, subsection, sentence, clause or part thereof is, for any reason, held to be invalid to unconstitutional by a court of competent jurisdiction, such decision shall not affect the validity of any remaining sections, subsections, sentences, clauses or part of this ordinance.

SECTION 8. Effective Date. This Ordinance shall take effect in accordance with law.

ENACTED, ORDAINED, AND APPROVED this _____day of _____ 2024 by the Council of the Borough of Carroll Valley, Adams County, Pennsylvania. ATTEST:

Secretary

Gayle Mathers, Assistant Borough Manager/Borough

CARROLL VALLEY BOROUGH COUNCIL

By:

: <u>Richard Mathews, Council President</u>

Mayor of the Borough of Carroll Valley

6

PUBLIC COMMENT

FOR YOUR INFORMATION

ours/Mileage March 2024				
Vehicle ID/ Equipment ID	Description	Beginning Miles/ Hours	Ending Miles/Hours	Total Miles/Hours
MS2	2010 Ford Expedition	87933	88237	304
MS3	2010 Ford F550 D/T	52662	52798	136
MS4	2001 Chevy B/T	83105	83123	18
MS5	2007 Freightliner Sweeper Truck	16168	16181	13
MS6	2012 INT 7400 D/T	14123	14123	0
MS7	1999 Int 5000 D/T	121281	121281	0
MS8	2015 Mack Granite	14354	14354	0
MS10	2012 Ford F550 D/T	79886	80093	207
MS 11	2016 Ford F550 D/t	40597	40790	193
MS12	2021 Mack Granite	2511	2511	0
Total Mileage				567
EQMS2	2006 Bobcat Skid loader	894	Inoperable 06/2023	
EQMS3	2021 Volvo loader	259	259	0
EQMS4	580 John Deere 570B Grader	773	773	0
EQMS5	6110 John Deere Boom Mower	1692	1692	0
EQMS6	Bandit Brush Chipper	365	368	3
EQMS10	2019 JCB Backhoe	1523	1540	17
EQPK3	301A John Deere tractor	Hour meter inoperable		
EQPK7	John Deere Gator	106	108	2
EQPK8	2023 Scag Mower	55.4	59	3.6
EQPK 6	2018 Simplicity mower	530	533	3
Total Equipment hours				28.6

Carroll Valley Borough

Activity Summary Report By Account For Product

Date Range From: 3/1/2024 1:30:03 PM To: 3/31/2024 1:30:03 PM

Product ID Product Name		Transactions	Total Quantity	Total Amount
Account: 001		Account Name: Highway dept		
01	UNLEADED	1	18.700	\$18.70
02	DIESEL	5	93.000	\$297.50
		Totals for Account:	111.700	\$316.20

Product ID Product Name Tr		Transactions	Total Quantity	Total Amount
Account: 002		Account Name: Police Dept		
01	UNLEADED	39	287.900	\$287.90
		Totals for Account:	287.900	\$287.90

Product ID	Product Name	Transactions	Total Quantity	Total Amount
Account: 003		Account Name: Codes		
01	UNLEADED	1	11.600	\$11.60
		Totals for Account:	11.600	\$11.60

Product ID	Product Name	Transactions	Total Quantity	Total Amount
Account: 005		Account Name: Sewer		
01	UNLEADED	3	69.100	\$69.10
		Totals for Account:	69.100	\$69.10

Product ID	Product Name	Transactions	Total Quantity	Total Amount
Account: 006		Account Name: Parks		
01	UNLEADED	2	9.500	\$9.50
02	DIESEL	1	7.700	\$24.63
		Totals for Account:	17.200	\$34.13

Product ID	Product Name	Transactions	Total Quantity	Total Amount
Account: 010		Account Name: Fairfield Area School District		
02	DIESEL	4	181.300	\$587.23
		Totals for Account:	181.300	\$587.23

Report Product Totals

Product ID	Product Name	Transactions	Total Quantity	Total Amount
01	UNLEADED	46	396.800	\$396.80
02	DIESEL	10	282.000	\$909.36
		Totals For Report:	678.800	\$1,306.16

Municipal Services Report March 2024

Road Work and Right of Way: 51 Man-Hours

- Road work performed included:
 - Removed large trees and chipped the branches from roadsides that fell during snowstorms.
 - Cleaned storm grates and roadside ditches of leaves.

Equipment Maintenance and Repair: 193.5 Man-Hours

- Municipal Services/Parks/Zoning/STP Departments:
 - Transported MS11 from Crouse Ford.
 - Replaced rear hub, brakes and rotor on MS 10 (2012 F-550)
 - Serviced EQPK6 and EQPK8 (Simplicity zero turn and Scag Zero Turn Mowers)
 - Removed snow removal equipment from MS6 and MS11 (2012 International S/A Dump truck and 2016 F-550)

Police Department: 2 Man-hours

• Moved electronic speed sign.

Parks and Property Maintenance: 506.5 Man-Hours

- Borough office building
 - Rototilled flowerbeds and removed dead foliage and weeds.
 - Prepared areas for the Easter Egg Hunt and parking for the event
- Ranch Park
 - Weekly trash removal
 - Tilled playground areas and removed weeds.
 - Leveled walking paths
- Carroll Commons Park
 - Trash removal.
 - Cleaning of the Cortner Pavilion after rentals
 - Rototilled around the parking area at the Cortner
 Pavilion, added topsoil, planted grass seed and mulched.

- Lake Kay Mini Park
 - Weekly Trash collection and removal.
 - Removed fallen tree branches.
- Lake Mae/" New" property
 - \circ Trash collection
 - Removed brush and tree piles.
- Municipal services facility
 - Cleaned breakroom and office area.
 - o Assisted loading items sold on municibid
 - Reorganized equipment in both storage barns
 - o Removed items to sell
 - Built new shelving
 - Replaced leaking water hydrant in wash bay
- Other Borough Properties
 - Removed tree from roof of barn along Rt16 and chipped

Admin, Events and Training: 42.5 Man-Hours

- Attended Staff Meetings
- Met with contractors on new construction lots to address driveway entrances and utilities.
- Transferred titles to police cars that were sold.
- Listed items to be sold on Municibid site.

Sewer Treatment Plant: 23 Man-Hours

• Stockpiled fill material from the sewer plant excavation.

Paid Time Off: 179.5 Man-Hours

 $\,\circ\,$ 179.5 hours- Sick, Comp, Holiday, and Vacation leave

Respectfully Submitted, Brad A. Sanders Brad A. Sanders MS Supervisor





BOROUGH OF CARROLL VALLEY WWTP MONTHLY REPORT

Month- Mar 2024

Total Monthly Flow- 5.376 MGD

- Average Monthly Flow- .173 MGD
- Sludge Hauled- 5,500 Gal
- Chlorine Usage- 125 Gal

Total Precipitation- 4.72"

Work Conducted and Comments


- Cleaned Chlorine Contact Tanks.
- Emptied the polishing lagoon and cleaned it out. Removed the aerator from the lagoon to be auctioned on municibid.
- On site inspections daily for the construction project.

WWTP CONSTRUCTION PROTECT UPDATE

The construction project is well underway. We are on schedule with no major issues to report. As of now the new control building has the footers poured and the first couple courses of block laid. The subfloor plumbing and electrical conduit has been run and is ready for stone, rebar, wire and concrete.

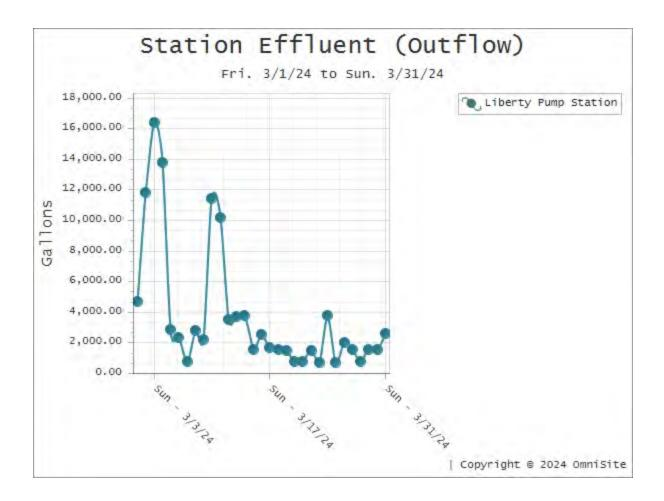
The excavation for the SBR tank is 90% complete. Stone base is being put in and forms are being set for the floor. The rest of the excavation will be done as soon as Adams electric re routes the electric line to the existing plant. It is scheduled to be done on 4/4/24.

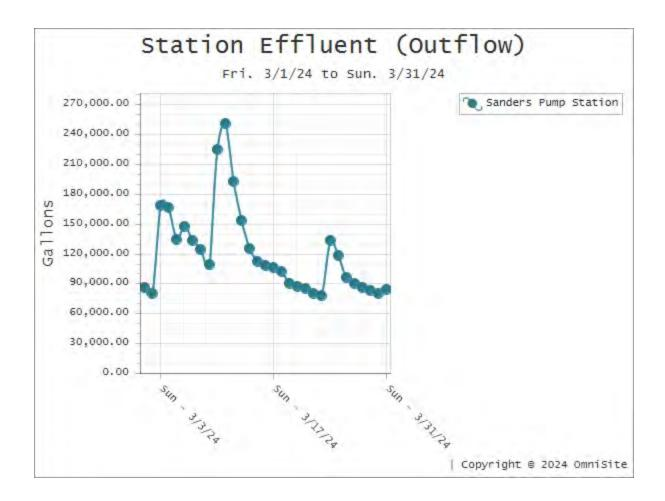




Å	DEPAR PROTE	TMENT OF EN	vania	TAL					MENTAL R						38	00-FM-8	3CW0435 3/2012	2												
Muni Wate	ity Name icipality: ershed: oratories:	Boro 13-D	roll Valley S ough of Ca) S Inc.		lley	-	County:	Ada	ns	-	Month: Permit No.: Renewal ap This permit	PA00 oplication	on due <u>180</u>	days	Year: Outfall: prior to expira pletion of Cor			-												
		Parameter	Flow		рН	Diss	olved Oxygen		TRC		CBOD5		TSS	Fe	ecal Coliform	Fe	cal Coliform		NH3-N		NH3-N		BOD5		TSS	F	Rainfall (in)			
		Stage	1		1		1		1		1		1		1		1		1		1		2		2					
Week	Day	Date	MGD	Q	S.U.	Q	mg/L	Q	mg/L	Q	mg/L	Q	mg/L	Q	No.	Q	No.	Q	mg/L	Q	mg/L	Q	mg/L	Q	mg/L	Q	in	Q	Q	
	Fri	3/1/24	0.136		7.7		11.2		0.09																					
	Sat	3/2/24	0.14		7.3		11.6		0.09																		0.62			
1	Sun Mon	3/3/24 3/4/24	0.283		7.0		9.3 8.7	-	0.06	_		_															0.4		_	
	Tue	3/5/24	0.227		7.3		8.3		0.11		2.5		3.0					<	0.1								0.26		_	
	Wed	3/6/24	0.212		7.4		8.3		0.07								276.0			1			115.0		60.0		0.18			
	Thu	3/7/24	0.191		7.5		9.6		0.1																		0.14			
┣	Fri Sat	3/8/24 3/9/24	0.166	+	7.6	┟┤	9.2 9.3	+	0.13	+	+	+		+				+		+	<u> </u>	+		╞┼┤			0.04		+	
2	Sun	3/10/24	0.351		7.1		8.9		0.08																		1.35			
	Mon	3/11/24	0.314		7.0		8.1		0.13																					
	Tue Wed	3/12/24 3/13/24	0.231 0.21		6.9 7.3		10.0 8.2	-	0.38	_		_																	 	
	Thu	3/14/24	0.168		7.2		8.3		0.21																					
	Fri	3/15/24	0.26		7.0		8.2		0.21																		0.17			
	Sat	3/16/24	0.163		7.3		8.4		0.25					_																
3	Sun Mon	3/17/24 3/18/24	0.184		7.1		8.4 7.9	-	0.23			_																	 _	
	Tue	3/19/24	0.105		7.1		8.4		0.36																					
	Wed	3/20/24	0.143		7.0		8.5		0.34		2.9		3.0			<	1.0	<	0.1				205.0		188.0					
	Thu Fri	3/21/24 3/22/24	0.125		7.2		9.1 8.1		0.27											_										
	Sat	3/22/24	0.115		7.0		7.7		0.47												1								_	
4	Sun	3/24/24	0.201		7.3		7.5		0.21																		1.08			
	Mon	3/25/24	0.152		7.2		7.4		0.32																					
	Tue Wed	3/26/24 3/27/24	0.14 0.124		7.3		7.9		0.24					_													0.08		 	
	Thu	3/28/24	0.124		7.0		7.0		0.28																		0.05			
	Fri	3/29/24	0.154		7.1		7.1		0.26																					
5	Sat Sun	3/30/24 3/31/24	0.082		7.0		8.3 7.2	_	0.18	_		_		_													0.35		 	
	Guil	0/01/24	0.100		7.1		1.2		0.20																		0.00			
																					-								_	
-														-												-			-	
Statist	ics for DMR			_		_	7	_	0.00		0.5	_	<u>,</u>	_			-		0.4	_	1		445	_	<u>.</u>	_			_	
		num (Conc.): num (Conc):			6.9 7.7		11.6		0.06		2.5 2.9		3			<	276	< <	0.1				115 205		60 188				-	
	Max Avg We	ekly (Conc.):					9		0.3		2.9		3.0				276	<	0				205		188					
		thly (Conc.):				\square	8.5		0.2		2.7		3.0			<	139	<	0.1	1		-	160	\square	124					
	Geometric N Max Avg W		0.242				17	+	0.4	1	3.6		4.3					<	0.1		<u> </u>		244		224		0.8		 +	
	Avg Mo	onthly (Load):	0.173				12		0.3	1	3.5		3.9					<	0.1				224		165		0.4			
		onthly (Load):	5.376				384		9		108.9		121.8					<	4.1				6941		5120		5			
		mum (Load): mum (Load):	0.082	+		+	6 26	+	0.1	-	3.5 3.6	+	3.6	-				< <	0.1	-		+	203 244	+	106 224		0.04		 	
	Dony WidA		0.001						5.1		0.0	1	1.0		1			. `	J. 1				-77		-17					
inquiry	of the perso	n or persons w	ho manage the	system of	or those persons	directly r		thering t	ne information, the	inform	ation submitted is,	to the be	st of my knowledg	e and be	luate the informatio elief, true, accurate															

Prepared By:	Jedidiah D Fetter	License No.	: S17793
Title:	Chief Operator	Date:	4/1/2024





- Pump Calculations for Carroll Valley Borough -Liberty Pump Station Friday, March 1, 2024 to Sunday, March 31, 2024

	- Date Range Statistics -												
Pump	AVG Cycles	Total Cycles	AVG Draw Down	AVG Runtime	Total Runtime	AVG GPM	AVG Effluent	Total Effluent					
1	2	76	00:04:38	00:11:23	05:53:00	158	1,886	58,474					
2	2	76	00:04:42	00:11:31	05:57:15	148	1,914	59,349					
3	0	0	00:00:00	00:00:00	00:00:00	0	0	0					
						Station:	3,800	117,823					

			- Pu	mp Cal	lculations -			
Device	Num	Station	Pump	Cycles	AVG Draw Down	Runtime	AVG GPM	Effluent
Date: 3/31/	/2024				<u>.</u>			
38033		Liberty Pump Station	1	2	00:03:35	00:07:11	155	1,113
38033		Liberty Pump Station	2	2	00:04:37	00:09:14	160	1,477
38033		Liberty Pump Station	3	0	00:00:00	00:00:00	0	0
							Station:	2,590
Date: 3/30/	/2024							
38033		Liberty Pump Station	1	1	00:04:48	00:04:48	163	782
38033		Liberty Pump Station	2	1	00:04:32	00:04:32	169	766
38033		Liberty Pump Station	3	0	00:00:00	00:00:00	0	0
							Station:	1,548
Date: 3/29/	/2024							
38033		Liberty Pump Station	1	1	00:04:48	00:04:48	164	787
38033		Liberty Pump Station	2	1	00:04:44	00:04:44	168	795
38033		Liberty Pump Station	3	0	00:00:00	00:00:00	0	0
							Station:	1,582
Date: 3/28/	/2024				·			
38033		Liberty Pump Station	1	1	00:04:49	00:04:49	164	789
38033		Liberty Pump Station	2	0	00:00:00	00:00:00	0	0
38033		Liberty Pump Station	3	0	00:00:00	00:00:00	0	0
							Station:	789

			- Pu	mp Cal	lculations -			
Device	Num	Station	Pump	Cycles	AVG Draw Down	Runtime	AVG GPM	Effluent
Date: 3/27/	2024		1	1	1			1
38033		Liberty Pump Station	1	1	00:04:43	00:04:43	163	768
38033		Liberty Pump Station	2	1	00:04:41	00:04:41	167	782
38033		Liberty Pump Station	3	0	00:00:00	00:00:00	0	0
							Station:	1,550
Date: 3/26/	2024		1	1	1	1	1	1
38033		Liberty Pump Station	1	1	00:03:53	00:03:53	163	632
38033		Liberty Pump Station	2	2	00:04:07	00:08:15	166	1,369
38033		Liberty Pump Station	3	0	00:00:00	00:00:00	0	0
							Station:	2,001
Date: 3/25/	2024			1	1	1	1	1
38033		Liberty Pump Station	1	1	00:04:42	00:04:42	155	728
38033		Liberty Pump Station	2	0	00:00:00	00:00:00	0	0
38033		Liberty Pump Station	3	0	00:00:00	00:00:00	0	0
							Station:	728
ate: 3/24/	2024		1	1	1	1	1	1
38033		Liberty Pump Station	1	2	00:04:58	00:09:57	154	1,532
38033		Liberty Pump Station	2	3	00:04:56	00:14:49	153	2,266
38033		Liberty Pump Station	3	0	00:00:00	00:00:00	0	0
							Station:	3,798
Date: 3/23/	2024							
38033		Liberty Pump Station	1	1	00:04:41	00:04:41	160	749
38033		Liberty Pump Station	2	0	00:00:00	00:00:00	0	0
38033		Liberty Pump Station	3	0	00:00:00	00:00:00	0	0
							Station:	749
Date: 3/22/	2024							
38033		Liberty Pump Station	1	1	00:04:46	00:04:46	159	757
38033		Liberty Pump Station	2	1	00:04:47	00:04:47	156	746

			- Pu	mp Ca	culations -			
Device	Num	Station	Pump	Cycles	AVG Draw Down	Runtime	AVG GPM	Effluent
38033		Liberty Pump Station	3	0	00:00:00	00:00:00	0	0
							Station:	1,503
ate: 3/21/	2024		1	1		1	1	I
38033		Liberty Pump Station	1	0	00:00:00	00:00:00	0	0
38033		Liberty Pump Station	2	1	00:04:51	00:04:51	162	785
38033		Liberty Pump Station	3	0	00:00:00	00:00:00	0	0
							Station:	785
ate: 3/20/	2024							
38033		Liberty Pump Station	1	1	00:04:48	00:04:48	162	777
38033		Liberty Pump Station	2	0	00:00:00	00:00:00	0	0
38033		Liberty Pump Station	3	0	00:00:00	00:00:00	0	0
							Station:	777
ate: 3/19/	2024		1			1	1	1
38033		Liberty Pump Station	1	1	00:04:28	00:04:28	165	737
38033		Liberty Pump Station	2	1	00:04:39	00:04:39	162	753
38033		Liberty Pump Station	3	0	00:00:00	00:00:00	0	0
							Station:	1,490
ate: 3/18/	2024			1		1	1	1
38033		Liberty Pump Station	1	1	00:04:27	00:04:27	173	769
38033		Liberty Pump Station	2	1	00:04:46	00:04:46	173	824
38033		Liberty Pump Station	3	0	00:00:00	00:00:00	0	0
							Station:	1,593
ate: 3/17/	2024							
38033		Liberty Pump Station	1	1	00:04:46	00:04:46	178	848
38033		Liberty Pump Station	2	1	00:04:46	00:04:46	184	877
38033		Liberty Pump Station	3	0	00:00:00	00:00:00	0	0
							Station:	1,725
ate: 3/16/	2024							
38033		Liberty Pump Station	1	1	00:04:23	00:04:23	189	828

Device	Num	Station	Pump	Cycles	AVG Draw Down	Runtime	AVG GPM	Effluer
38033		Liberty Pump Station	2	2	00:04:25	00:08:50	195	1,722
38033		Liberty Pump Station	3	0	00:00:00	00:00:00	0	0
							Station:	2,550
ate: 3/15/	2024		1	1				
38033		Liberty Pump Station	1	1	00:04:21	00:04:21	198	861
38033		Liberty Pump Station	2	1	00:03:29	00:03:29	208	724
38033		Liberty Pump Station	3	0	00:00:00	00:00:00	0	0
							Station:	1,585
ate: 3/14/	2024							
38033		Liberty Pump Station	1	3	00:03:43	00:11:09	206	2,296
38033		Liberty Pump Station	2	2	00:03:33	00:07:07	208	1,480
38033		Liberty Pump Station	3	0	00:00:00	00:00:00	0	0
							Station:	3,776
ate: 3/13/	2024				-			
38033		Liberty Pump Station	1	2	00:03:32	00:07:04	210	1,484
38033		Liberty Pump Station	2	3	00:03:40	00:11:02	204	2,250
38033		Liberty Pump Station	3	0	00:00:00	00:00:00	0	0
							Station:	3,734
ate: 3/12/	2024							
38033		Liberty Pump Station	1	3	00:03:34	00:10:44	199	2,135
38033		Liberty Pump Station	2	2	00:03:41	00:07:22	193	1,421
38033		Liberty Pump Station	3	0	00:00:00	00:00:00	0	0
							Station:	3,556
ate: 3/11/	2024							
38033		Liberty Pump Station	1	6	00:04:22	00:26:12	178	4,663
38033		Liberty Pump Station	2	7	00:04:24	00:30:53	180	5,559
38033		Liberty Pump Station	3	0	00:00:00	00:00:00	0	0

Report prepared by OmniSite www.omnisite.com Created 4/3/2024 at 8:46 AM

			- Pu	mp Cal	lculations -			
Device	Num	Station	Pump	Cycles	AVG Draw Down	Runtime	AVG GPM	Effluent
38033		Liberty Pump Station	1	7	00:04:59	00:34:57	165	5,766
38033		Liberty Pump Station	2	7	00:05:04	00:35:31	159	5,647
38033		Liberty Pump Station	3	0	00:00:00	00:00:00	0	0
							Station:	11,413
Date: 3/9/2	024							
38033		Liberty Pump Station	1	2	00:04:11	00:08:22	173	1,447
38033		Liberty Pump Station	2	1	00:04:49	00:04:49	164	789
38033		Liberty Pump Station	3	0	00:00:00	00:00:00	0	0
							Station:	2,236
Date: 3/8/2	024		1		1			
38033		Liberty Pump Station	1	2	00:04:18	00:08:37	164	1,413
38033		Liberty Pump Station	2	2	00:04:10	00:08:20	171	1,425
38033		Liberty Pump Station	3	0	00:00:00	00:00:00	0	0
							Station:	2,838
Date: 3/7/2	024							
38033		Liberty Pump Station	1	0	00:00:00	00:00:00	0	0
38033		Liberty Pump Station	2	1	00:04:50	00:04:50	160	773
38033		Liberty Pump Station	3	0	00:00:00	00:00:00	0	0
							Station:	773
Date: 3/6/2	024							
38033		Liberty Pump Station	1	2	00:04:53	00:09:46	158	1,543
38033		Liberty Pump Station	2	1	00:05:03	00:05:03	160	808
38033		Liberty Pump Station	3	0	00:00:00	00:00:00	0	0
							Station:	2,351
Date: 3/5/2	024							
38033		Liberty Pump Station	1	2	00:04:40	00:09:21	158	1,477
38033		Liberty Pump Station	2	2	00:04:25	00:08:51	160	1,416
38033		Liberty Pump Station	3	0	00:00:00	00:00:00	0	0

			- Pu	mp Cal	lculations -			
Device	Num	Station	Pump	Cycles	AVG Draw Down	Runtime	AVG GPM	Effluent
							Station:	2,893
ate: 3/4/2	024				·			
38033		Liberty Pump Station	1	8	00:05:11	00:41:28	157	6,510
38033		Liberty Pump Station	2	9	00:05:13	00:47:00	155	7,285
38033		Liberty Pump Station	3	0	00:00:00	00:00:00	0	0
							Station:	13,795
ate: 3/3/2	024				1			
38033		Liberty Pump Station	1	11	00:05:02	00:55:29	152	8,433
38033		Liberty Pump Station	2	10	00:05:03	00:50:38	157	7,949
38033		Liberty Pump Station	3	0	00:00:00	00:00:00	0	0
							Station:	16,382
ate: 3/2/2	024		1		1	1		
38033		Liberty Pump Station	1	7	00:04:43	00:33:03	164	5,420
38033		Liberty Pump Station	2	8	00:04:52	00:39:01	164	6,398
38033		Liberty Pump Station	3	0	00:00:00	00:00:00	0	0
							Station:	11,818
ate: 3/1/2	024		1		1	1		
38033		Liberty Pump Station	1	3	00:05:05	00:15:17	159	2,430
38033		Liberty Pump Station	2	3	00:04:48	00:14:25	157	2,263
38033		Liberty Pump Station	3	0	00:00:00	00:00:00	0	0
							Station:	4,693

- Pump Calculations for Carroll Valley Borough -Sanders Pump Station Friday, March 1, 2024 to Sunday, March 31, 2024

	- Date Range Statistics -											
Pump	AVG Cycles	Total Cycles	AVG Draw Down	AVG Runtime	Total Runtime	AVG GPM	AVG Effluent	Total Effluent				
1	66	2,067	00:01:22	01:31:24	47:13:30	435	40,235	1,247,294				
2	66	2,064	00:01:22	01:31:09	47:05:41	435	40,121	1,243,763				
3	66	2,063	00:01:21	01:29:58	46:28:58	439	39,948	1,238,407				
						Station:	120,304	3,729,464				

			- Pu	mp Cal	lculations -			
Device	Num	Station	Pump	Cycles	AVG Draw Down	Runtime	AVG GPM	Effluent
Date: 3/31/	2024				·			
37005		Sanders Pump Station	1	51	00:01:17	01:06:08	427	28,238
37005		Sanders Pump Station	2	51	00:01:17	01:06:00	427	28,182
37005		Sanders Pump Station	3	51	00:01:17	01:05:37	431	28,280
							Station:	84,700
Date: 3/30/	/2024						·	
37005		Sanders Pump Station	1	50	00:01:17	01:04:35	421	27,189
37005		Sanders Pump Station	2	49	00:01:17	01:03:06	424	26,754
37005		Sanders Pump Station	3	49	00:01:16	01:02:27	423	26,416
							Station:	80,359
Date: 3/29/	2024							
37005		Sanders Pump Station	1	50	00:01:17	01:04:39	427	27,605
37005		Sanders Pump Station	2	51	00:01:17	01:05:55	424	27,948
37005		Sanders Pump Station	3	51	00:01:16	01:05:12	430	28,036
							Station:	83,589
Date: 3/28/	2024							
37005		Sanders Pump Station	1	52	00:01:17	01:07:18	426	28,669
37005		Sanders Pump Station	2	52	00:01:17	01:07:29	426	28,747
37005		Sanders Pump Station	3	52	00:01:16	01:06:35	429	28,564
							Station:	85,980

			- Pu	mp Cal	lculations -			
Device	Num	Station	Pump	Cycles	AVG Draw Down	Runtime	AVG GPM	Effluent
Date: 3/27/	2024							
37005		Sanders Pump Station	1	54	00:01:18	01:10:32	420	29,624
37005		Sanders Pump Station	2	54	00:01:18	01:10:25	430	30,279
37005		Sanders Pump Station	3	54	00:01:17	01:09:36	433	30,136
							Station:	90,039
Date: 3/26/	2024							
37005		Sanders Pump Station	1	58	00:01:18	01:16:18	421	32,122
37005		Sanders Pump Station	2	57	00:01:19	01:15:14	427	32,124
37005		Sanders Pump Station	3	58	00:01:17	01:15:16	431	32,439
							Station:	96,685
Date: 3/25/	2024							
37005		Sanders Pump Station	1	68	00:01:21	01:32:11	427	39,362
37005		Sanders Pump Station	2	69	00:01:21	01:33:12	428	39,889
37005		Sanders Pump Station	3	68	00:01:20	01:30:41	435	39,447
							Station:	118,698
Date: 3/24/	2024							
37005		Sanders Pump Station	1	74	00:01:23	01:43:20	438	45,260
37005		Sanders Pump Station	2	73	00:01:24	01:42:25	434	44,448
37005		Sanders Pump Station	3	73	00:01:23	01:41:09	435	44,000
							Station:	133,708
Date: 3/23/	2024							
37005		Sanders Pump Station	1	47	00:01:17	01:00:52	423	25,746
37005		Sanders Pump Station	2	48	00:01:17	01:01:57	423	26,204
37005		Sanders Pump Station	3	48	00:01:16	01:01:24	426	26,156
							Station:	78,106
Date: 3/22/	2024							
37005		Sanders Pump Station	1	51	00:01:18	01:07:05	419	28,107
37005		Sanders Pump Station	2	49	00:01:17	01:03:31	418	26,549

			- Pu	mp Ca	lculations -			
Device	Num	Station	Pump	Cycles	AVG Draw Down	Runtime	AVG GPM	Effluent
37005		Sanders Pump Station	3	48	00:01:16	01:01:35	425	26,172
							Station:	80,828
Date: 3/21/	2024		1	1	1			
37005		Sanders Pump Station	1	52	00:01:18	01:07:40	424	28,690
37005		Sanders Pump Station	2	52	00:01:18	01:07:52	424	28,775
37005		Sanders Pump Station	3	51	00:01:17	01:05:52	429	28,256
							Station:	85,721
Date: 3/20/	2024							
37005		Sanders Pump Station	1	53	00:01:18	01:08:55	424	29,220
37005		Sanders Pump Station	2	52	00:01:18	01:07:49	424	28,754
37005		Sanders Pump Station	3	53	00:01:17	01:08:13	428	29,196
							Station:	87,170
Date: 3/19/	2024			1	1	1		
37005		Sanders Pump Station	1	54	00:01:18	01:10:16	424	29,793
37005		Sanders Pump Station	2	55	00:01:18	01:11:49	426	30,593
37005		Sanders Pump Station	3	54	00:01:17	01:09:41	427	29,754
							Station:	90,140
Date: 3/18/	2024		1	1	1	1	<u> </u>	
37005		Sanders Pump Station	1	61	00:01:19	01:20:33	428	34,475
37005		Sanders Pump Station	2	60	00:01:19	01:19:29	428	34,018
37005		Sanders Pump Station	3	61	00:01:18	01:19:25	434	34,466
							Station:	102,959
Date: 3/17/	2024		1	1				
37005		Sanders Pump Station	1	63	00:01:19	01:23:03	426	35,379
37005		Sanders Pump Station	2	63	00:01:19	01:23:16	433	36,054
37005		Sanders Pump Station	3	62	00:01:18	01:21:02	435	35,249
							Station:	106,682
Date: 3/16/	2024							
37005		Sanders Pump Station	1	63	00:01:19	01:23:05	429	35,642

Device	Num	Station	Pump	Cycles	AVG Draw Down	Runtime	AVG GPM	Effluer
37005		Sanders Pump Station	2	64	00:01:19	01:24:36	429	36,293
37005		Sanders Pump Station	3	64	00:01:18	01:23:44	432	36,172
							Station:	108,10
ate: 3/15/	2024		1				1	
37005		Sanders Pump Station	1	66	00:01:19	01:27:33	435	38,084
37005		Sanders Pump Station	2	65	00:01:19	01:26:06	433	37,281
37005		Sanders Pump Station	3	65	00:01:18	01:25:11	433	36,884
							Station:	112,24
ate: 3/14/	2024							
37005		Sanders Pump Station	1	71	00:01:20	01:35:11	435	41,404
37005		Sanders Pump Station	2	72	00:01:20	01:36:38	438	42,325
37005		Sanders Pump Station	3	72	00:01:19	01:35:43	440	42,115
							Station:	125,84
ate: 3/13/	2024							
37005		Sanders Pump Station	1	84	00:01:23	01:56:39	442	51,559
37005		Sanders Pump Station	2	84	00:01:23	01:56:27	440	51,238
37005		Sanders Pump Station	3	84	00:01:22	01:54:58	446	51,275
							Station:	154,07
ate: 3/12/	2024					1		
37005		Sanders Pump Station	1	98	00:01:27	02:22:13	451	64,139
37005		Sanders Pump Station	2	98	00:01:26	02:21:51	461	65,392
37005		Sanders Pump Station	3	98	00:01:25	02:19:27	458	63,868
							Station:	193,39
ate: 3/11/	2024							
37005		Sanders Pump Station	1	113	00:01:34	02:58:07	478	85,139
37005		Sanders Pump Station	2	112	00:01:34	02:56:17	473	83,382
37005		Sanders Pump Station	3	112	00:01:32	02:53:04	480	83,072
							Station:	251,59

	- Pump Calculations -												
Device	Num	Station	Pump	Cycles	AVG Draw Down	Runtime	AVG GPM	Effluen					
37005		Sanders Pump Station	1	94	00:01:34	02:28:42	504	74,944					
37005		Sanders Pump Station	2	94	00:01:34	02:28:10	508	75,268					
37005		Sanders Pump Station	3	94	00:01:33	02:26:23	509	74,509					
							Station:	224,721					
Date: 3/9/2	024												
37005		Sanders Pump Station	1	64	00:01:19	01:24:30	431	36,419					
37005		Sanders Pump Station	2	64	00:01:19	01:24:49	425	36,047					
37005		Sanders Pump Station	3	65	00:01:18	01:25:01	434	36,897					
							Station:	109,363					
Date: 3/8/2	024				1								
37005		Sanders Pump Station	1	71	00:01:20	01:35:27	438	41,807					
37005		Sanders Pump Station	2	71	00:01:20	01:35:20	434	41,374					
37005		Sanders Pump Station	3	71	00:01:19	01:34:21	443	41,797					
							Station:	124,978					
Date: 3/7/2	024												
37005		Sanders Pump Station	1	75	00:01:21	01:42:16	440	44,997					
37005		Sanders Pump Station	2	75	00:01:21	01:41:48	439	44,690					
37005		Sanders Pump Station	3	75	00:01:20	01:40:52	440	44,381					
							Station:	134,068					
Date: 3/6/2	024												
37005		Sanders Pump Station	1	80	00:01:23	01:51:30	445	49,617					
37005		Sanders Pump Station	2	80	00:01:23	01:50:55	446	49,468					
37005		Sanders Pump Station	3	80	00:01:22	01:49:29	448	49,048					
							Station:	148,133					
Date: 3/5/2	024												
37005		Sanders Pump Station	1	75	00:01:22	01:42:34	435	44,616					
37005		Sanders Pump Station	2	75	00:01:22	01:43:11	438	45,194					
37005		Sanders Pump Station	3	75	00:01:20	01:41:09	444	44,910					

- Pump Calculations -												
Device	Num	Station	Pump	Cycles	AVG Draw Down	Runtime	AVG GPM	Effluent				
							Station:	134,720				
Date: 3/4/2	.024				·							
37005		Sanders Pump Station	1	88	00:01:25	02:05:11	451	56,457				
37005		Sanders Pump Station	2	88	00:01:24	02:03:54	444	55,011				
37005		Sanders Pump Station	3	88	00:01:23	02:02:49	450	55,267				
							Station:	166,735				
Date: 3/3/2	.024				1		1					
37005		Sanders Pump Station	1	85	00:01:27	02:04:21	458	56,952				
37005		Sanders Pump Station	2	85	00:01:27	02:03:41	452	55,904				
37005		Sanders Pump Station	3	85	00:01:26	02:02:02	458	55,891				
							Station:	168,747				
Date: 3/2/2	.024				1		1					
37005		Sanders Pump Station	1	50	00:01:17	01:04:50	418	27,100				
37005		Sanders Pump Station	2	50	00:01:17	01:04:48	419	27,151				
37005		Sanders Pump Station	3	49	00:01:16	01:02:35	423	26,472				
							Station:	80,723				
Date: 3/1/2	.024				1		1					
37005		Sanders Pump Station	1	52	00:01:18	01:07:56	426	28,939				
37005		Sanders Pump Station	2	52	00:01:18	01:07:41	420	28,427				
37005		Sanders Pump Station	3	53	00:01:17	01:08:25	428	29,282				
							Station:	86,648				